Landowners ODP 12 Rolleston c/-Angelene L Holton

5 December 2018

ourspace@greaterchristchurch.org.nz

Attention: Keith Tallentire (Partnership Manager)

Submission

Our Space 2018-2048: Greater Christchurch Settlement Pattern Update

Thank you for our phone call today and please accept this a late submission on the Our Space 2018-2048: Greater Christchurch Settlement Pattern Update, which I hope will be accepted as I have been travelling out of the city.

I would like to be heard in support of this submission if there is an opportunity.

I have been submitting to the Selwyn District Council and various authorities on behalf of the landowners of this ODP12B, Rolleston since 2009. This submission is also on behalf of that group of landowners. The area of ODP12B was approved by the Selwyn District Council to be incorporated into the Selwyn District Plan. I now take this the opportunity to reiterate earlier submissions regarding the proposed rezoning of ODP12b along East Maddisons Road in Rolleston (see Appendix 1 & 3).

Submission in Support of Our Space 2018-2048 in the following aspects:

- 1. Support a change to the Canterbury Regional Policy Statement to allow Chapter 6 and Map A the flexibility to respond to housing needs in the Rolleston area.
- 2. Support that additional housing capacity be directed to Rolleston as the key town in the District.
- 3. Support public transport and roading enhancements in the Selwyn District including improved public transport, completion of the Southern Motorway and development of district CRET's roads.

Previously I have submitted on both the draft Regional Policy Statement and on Plan Change 7 prior to the earthquakes, seeking residential zoning allowing allocation of 200-300 houses for the last remaining 400m of East Maddisons Road (<u>http://www.selwyn.govt.nz/ data/assets/pdf file/0008/26927/S16-Angelene-</u>Holton.pdf).

I have also submitted on the Rolleston Structure Plan, LURP and Southern Motorway proposals all of which encouraged development of the Rolleston area. Within reason and where there is adjacent infrastructure, land owners like myself wishing to develop their properties should be able to do so. The area referred to by the Council as ODP12B is certainly 'development ready' with the recent installation of sewer and water supply along this section of East Maddisons Road. Development of OPD12 B has been recognised and supported by the Selwyn District Council (See Appendix 2).

The seven landowners of ODP12b also jointly support the inclusion of ODP Area 12B as an extension to the Outline Development Plan for Area ODP12. In 2014, the Council contracted Tonkin & Taylor to undertake Geotechnical and Preliminary Site Investigation work to confirm suitability of the land for development.

Inclusion of area ODP12B in the residential zoning is important as it provides important vehicle, cycle and pedestrian links between East Maddisons Road and Dunns Crossing Road and residential development between the existing residential zone the proposed CRETS road. It will also enhance use of infrastructure given that the land on three sides is also residential.

Whilst we understand the complications related to the boundaries of the Canterbury Regional Policy Statement, we remain dismayed, given the Council's earlier support for this zoning, that nothing has happened nor indeed has the Council signalled that it will proceed with the change it earlier agreed to once the CRPS is reviewed.

We will of course submit when further specific zoning proposals are notified as part of any further review.

Yours sincerely

Angelene Holton

18 May 2015

Minister of Earthquake Recovery Canterbury Earthquake Recovery Authority c/- Environment Canterbury

AMENDMENT TO LAND USE RECOVERY PLAN – MAP1: LAND USE RECOVERY PLAN FOCUS AREA -REINSTATEMENT OF GREENFIELDS ODP 12B ROLLESTON TO SELWYN DISTRICT PLAN – ACTION 18

Dear Minister

As all the landowners of Selwyn District Council ODP Area 12B (Appendix 3) we are urgently seeking the reinstatement of ODP Area 12B into the LURP (Appendix 1 - Map 1) to recognise Selwyn District Council Plan changes. This land was included as Living Z in the SDC following the Minister's notification of the LURP on December 2014. However, this land does not appear in LURP Map 1 for Rolleston, and no explanation has been given as to why it has not been included.

- 1. Following support of **all** landowners in ODP Area 12B the SDC included this small area as part of the ODP Area 12A land Living Z zone and published it as such in its District Plan following the Ministers notice of the LURP in December 2014. A geotechnical and Preliminary Site Investigation work was also undertaken on this block of land by Tonkin and Taylor. As a result of this notification I and other land owners have now been approached by land agents acting on behalf of interested developers regarding possible sale. We were informed by the SDC planners that this land had been identification of priority areas for development required for the major CRETs road adjacent to Faringdon, primary and secondary road transport and cycleway links. Subsequently the land had been rezoned to Living Z as appears in Appendix 1.
- 2. I have attached the SDC planning maps which show how this ODP 12A & B was included by SDC (Appendix 1). There has been no explanation given for this removal to the landowners from the SDC or Environment Canterbury officials. We are seeking an urgent amendment to the LURP (Map 1) and SDC (Map 110 Sheet 1 page 116) to reinstate this ODP12B land as part of ODP12A. It is unacceptable that property owners and the wider public cannot have complete confidence in the Selwyn District Plan (a regulatory documents) as published online and to arbitrarily revert zoning from Living Z a few months later is completely reprehensible.
- 3. Inclusion of ODP Area 12B in the residential zoning is important as it provides important transport, vehicle, cycle and pedestrian links between East Maddisons Road and Dunns Crossing Road and residential development between the existing residential zone the proposed CRETS road. It will also enhance use of infrastructure given that the land on three sides is also residential. We are now completely dismayed and at loss to understand why this amendment is no longer included in the LURP for the Selwyn District Council. It makes no sense whatsoever to the overall form and function of Rolleston Township, and the interconnectivity of transport, reserves, water and wastewater linkages for ODP 12A to have this ODP12B deliberately removed.
- 4. Without the CRETS collector, inner primary and secondary roads shown in Map Area ODP 12A & 12B there is a danger that future development will be delayed and ad hoc losing an

important opportunity now to integrate ODP12, with ODP10, PC7, PC8, PC9 and Faringdon, and ultimately with

the new Rolleston High School and Foster Recreational Park. The roundabout intersection at Goulds and East Maddisons Road is now extremely dangerous due to increased traffic flows and the proposed CRETs road is an essential part of connectivity and safety for this area. Without the CRETs road, diversion of East Maddisons Road and the Faringdon subdivision will not be able to be completed safely and the south east cohesion of Rolleston will be entirely lost.

- 5. The CRETS collector road linking these areas and ODP 12B to Faringdon must be seen as an important part of the LURP and SDC's strategic and RSP planning process. Without it South East residential Rolleston including ODP10 (Goulds Road) and Faringdon will lose all transport and wastewater integration and connection with other rapidly developing sections of Rolleston. This is an important CRETs transport route supporting the Southern Motorway extension as Road of National Significance and will allow eastern Rolleston residential traffic to continue to move smoothly to towards Selwyn Road and beyond as it does now. We believe the inclusion of ODP12B with ODP12 will greatly assist in safe and efficient transport routes for this area connecting them to the wider areas of the upgraded Springston Rolleston and Selwyn Roads. This is especially important given the growth in areas such as Lincoln (Lincoln Hub), Prebbleton and Hornby.
- It should be remembered that residential rezoning of this land <u>is not new and submissions</u> <u>have been lodged with the SDC since 2008.</u> Under the 2009 Rolleston Structure Plan (RSP 2009) these seven properties sat within SR5 proposed for residential zoned development (stage 2A) from 2017.
- 7. Inclusion of the land as residential also helps support the government's desire to provide more affordable housing through greater supply of residentially zoned land. Interestingly in the Christchurch Press on Monday 11 May the Real Estate Institute is quoted to saying "Rising land prices have also added to new-home costs. New sections are smaller than five years ago but prices have jumped from \$160,000 to \$190,000." Reducing the scarcity of land for residential development will provide a platform for more affordable housing. Although much is said about the Auckland housing market there is an opportunity to ensure that the greater Christchurch area does not finish up with the same dilemma.
- 8. The comment has been made that there is conflict between the planning communities and the Christchurch City Council who wish to limit high growth of areas such as Rolleston to prevent people moving outside of the CCC boundaries. This is also completely reprehensible, contrary to

Government Policy and should not be supported by CERA or central government.

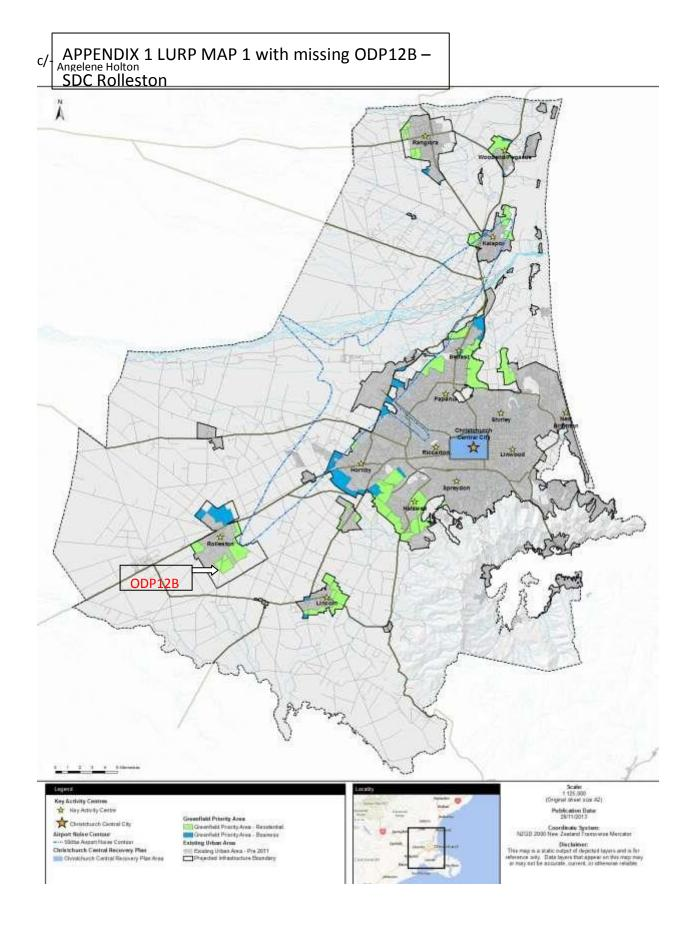
9. Given the SDCs publication of the plan we intend to copy this submission to the Minister of Local Government. Also perhaps a copy to the Minister of Housing. We have been informed that there a no planning instruments available to seek rectification of this reprehensible situation (e.g. a private plan change under the RMA).

We look forward to the reinstatement of ODP 12 in its entirety in the SDC District Plan and

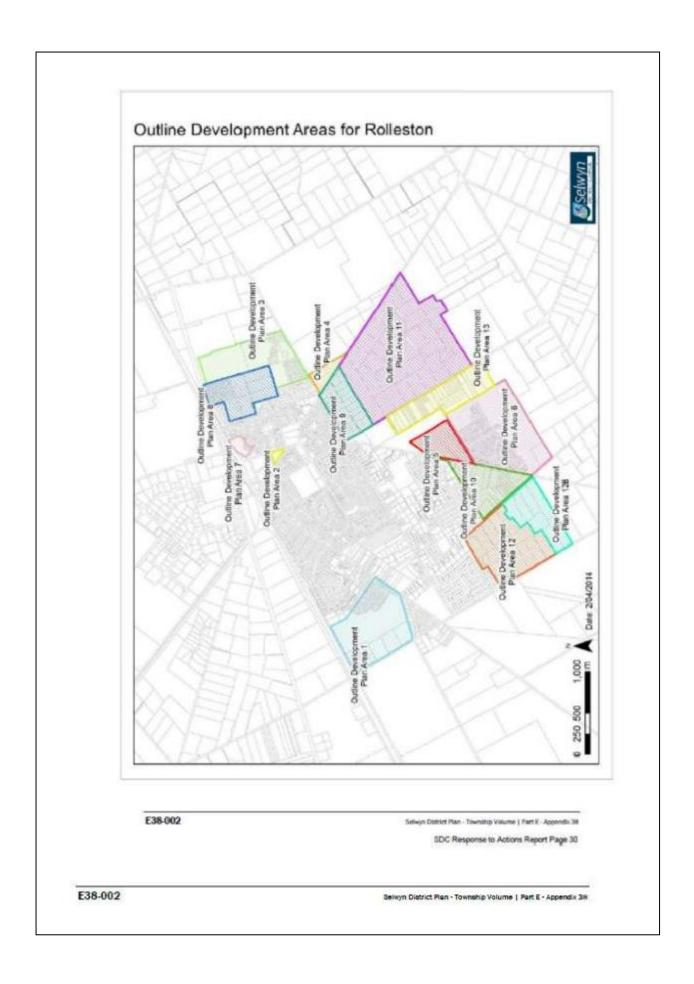
LURP. Yours sincerely

figelene

Outline Development Plan 12B Landowners



Appendix 1 – Selwyn District Council District Plan Appendices amended to include Outline Development Plan Area 12 – Including CRETS Road, primary and secondary roading, cycleways, reserves and extent of Living Z zone to provide continuity between Rolleston ODP areas and Faringdon.



OUTLINE DEVELOPMENT PLAN AREA 12

INTRODUCTION

This Outline Development Plan (ODP) is for Development Area 12. ODP Area 12 comprises 87ha and is bound by East Maddisons Road to the north-east and Dunns Crossings Road the northwest.

The area is identified in the Land Use Recovery Plan (LURP) as a greenfield priority area.

The ODP embodies a development framework and utilises design concepts that are in accordance with:

- The Land Use Recovery Plan (LURP)
- Policy B4.3.7 and B4.3.77 of the District Plan
- Canterbury Regional Policy Statement
- The Rolleston Structure Plan
- The Greater Christohurch Urban Development Strategy (UDS)
- The Ministry for the Environment's Urban Design Protocol
- 2007 Christohuroh, Rolleston and Environs Transportation Study (CRETS)
- 2009 Subdivision Design Guide

A single Overall ODP is accompanied by three more specific plans that reference the Density, Movement Network and Green/Blue Networks.

DENSITY PLAN

The ODP area shall achieve a minimum of 10 household lots per hectare. ODP Area 12 supports a variety of allotment sizes within the Living Z framework to achieve this minimum density requirement. Should this area be developed in stages, confirmation at the time of subdivision of each stage, and an assessment as to how the minimum density of 10hh/ha for the overall ODP can be achieved, will be required.

ODP Area 12 predominantly provides for low density sections, although some medium density housing options have been supported along the Primary and Secondary Roads. Medium Density areas have been identified in accordance with the design principles of Policy B3.4.3. Minor changes to the boundaries of medium density areas will remain in general accordance with the ODP provided such changes meet the criteria below and the Medium Density lots created have a consent notice registered on the title stating that they are subject to the medium density provisions:

- Ability to access future public transport provisions, such as bus routes;
- Access to community and neighbourhood facilities;
- Proximity to Neighbourhood Parks and/or green spaces;

E38-074

Selwyn District Plan - Township Volume | Part E - Appendix 38

- North-west orientation, where possible, for outdoor areas and access off southern and south-eastern boundaries is preferred;
- · Distribution within blocks to achieve a mix of section sizes and housing typologies; and
- To meet the minimum 10hh/ha density requirement and development yield.

Existing dwellings and buildings will have to be taken into account when investigating subdivision layout and design

Lower density allotments with an average lot size of 1000m₂ are necessary on the north-western boundary to integrate the site with the adjoining Living 1B zone to achieve a progressive transition between residential and lower density residential densities. Appropriate interface treatments at the boundary between residential and low density residential activities, and the methods to protect these treatments in the long term, could include fencing and landscaping.

MOVEMENT NETWORK

For the purposes of this ODP, it is anticipated that the built standard for a —Primary Roadl will be the equivalent to the District Plan standards for a Collector Road or Local-Major Road standards, and a —Secondary Roadl will be the equivalent to the District Plan standards for a Local-Major or Local-Intermediate Road. The ODP provides for an integrated transport network incorporating:

- Primary and Secondary Roads linking the East Maddisons Collector Road to the east, the CRETS Collector Road to the south and the Dunns Crossing Collector Road to the west;
- active transport connections at the boundary of the development area from the Dunns Crossing Collector Road to the south-west, the CRETS Collector Road to the south-east and the East Maddisons Collector Road to the north-east to adjacent neighbourhoods that facilitate the use of existing and future public transport options;
- pedestrian and cycle corridors and connections to encourage viable alternatives modes of transport to private motor vehicles.

Roading connections have been designed to achieve permeability, whilst minimising the number of new intersections and maintaining appropriate intersection spacing. The proposed roading hierarchy will deliver an accessible and coherent neighbourhood that provides safe and efficient access to the new development.

A Collector Road, identified as part of the CRETS (2007 Christchurch, Rolleston and Environs Transportation Study) is proposed at the southern boundary of the site and further supports the integration of the site with the wider transport network. This Collector Road spans across several neighbourhoods and ODP areas on the southern boundary of the township. It is significant in supporting an east-west network function and it is part of an expanded ring road system for Rolleston. Although this Collector Road is envisaged to cater for a large proportion of vehicle movements going through ODP Area 12, it is not a high-speed corridor and is intended foremost to provide direct access to adjoining sites. To this end, it is envisaged that the CRETS Collector Road will interact with the adjacent neighbourhoods, rather than creating severance between them. Its streetscape and speed environment is expected to be similar to that of Lowes Road, which serves an important transport function for the northern portion of Rolleston.

Three connections from the internal Primary Roads integrate the transport network for ODP Area 12 with the East Maddisons Collector Road to the north-east, the CRETS Collector Road to the south and the Dunns Crossing Collector Road to the south-west. The Primary Roads provide essential connections to the wider Rolleston transport network, including specifically to the surrounding Collector Roads and integration with ODP Area 10 to the east. The Primary Road

Selwyn District Plan - Township Volume | Part E - Appendix 38

connection to Dunns Crossings Road, which runs through the centre of the site, links to the proposed CRETS Collector Road. Dunns Crossing Road is to be sealed and upgraded as part of the wider development requirements.

The transport network for ODP Area 12 shall integrate into the pedestrian and cycle network established in adjoining neighbourhoods and the wider township. The Primary and Secondary Roads will provide footpaths and cycle routes, including designated cycle lanes where appropriate. Adequate space must be provided within the tertiary road network for cyclists and to facilitate safe and convenient pedestrian movements. Two walking and cycling links that are a minimum width of 6m are proposed between the Secondary Roads in the north-eastern corner of the development block to achieve the necessary level of connectivity through the subdivision and integration with East Maddisons Road.

The proposed north-south and east-west aligned Secondary Road connections perform similar functions to the Primary Roads, providing discernible and easily navigable access arrangements throughout the site as well as good external links and connections to adjoining neighbourhoods. The alignment and position of the intersections associated with the Secondary Roads primarily support the internal roading network and the mixed density residential development sites, catering less to through vehicle traffic.

The remaining internal roading layout must be able to respond to the possibility that this area may be developed progressively over time. Road alignments must be arranged in such a way that long term interconnectivity is achieved once the block is fully developed. An integrated network of tertiary roads must facilitate the internal distribution of traffic, and if necessary, provide additional access to properties. Any tertiary roads are to adopt a narrow carriageway width to encourage slow speeds and to achieve a residential streetscape. It is anticipated that roads with a current speed limit over 70km/h will be reduced to support urban development by delivering a safe and efficient transport network.

GREEN NETWORK

Seven Neighbourhood Parks are required to be established throughout the 87ha development block. The location of these reserves has been determined based on the amount of reserves established in the wider area and to ensure that an open space is provided within 500m walking radius of their homes.

The Neighbourhood Parks will provide passive recreation opportunities and will each be of a size that reflects both the reserve's purpose and the neighbourhood's character. The alignment of these open spaces along primary routes will create a connected open space network. The Foster Recreation Park provides access to active recreation opportunities.

Where possible, Medium Density Housing is located immediately adjacent to Neighbourhood Parks to compensate for the reduced private open space available for each of the individual allotments, In addition, co-locating green space reserves alongside residential housing support passive surveillance and assist in promoting enhanced safety and security for local residents and people using the green space network.

There is an opportunity to integrate the collection, treatment and disposal of stormwater with open space reserves where appropriate. Pedestrian and cycle paths are required to integrate the road network into the green network, to ensure a high level of connectivity is achieved, and to maximise the utility of the public space.

Council's open space requirements cited in the Long Term Plan and Activity Management Plans should be referred to during subdivision design.

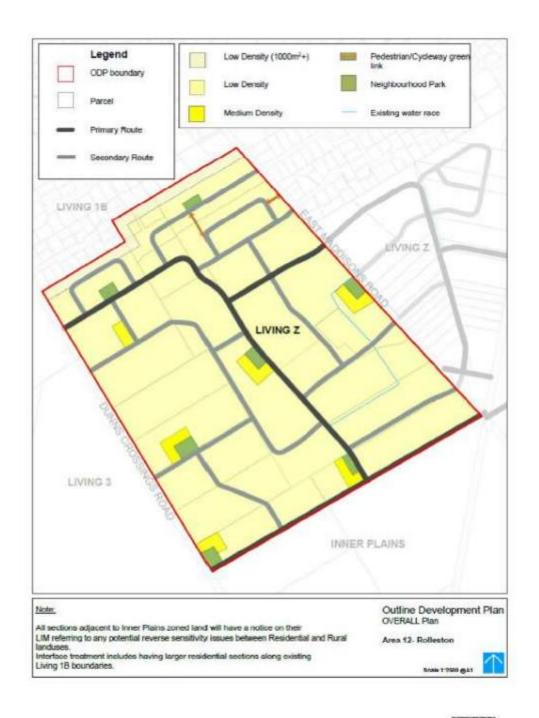
BLUE NETWORK

E38-076

Selwyn Diatrict Plan - Township Volume | Part E - Appendix 38

- Stormwater The underlying soils are relatively free-draining that generally support the discharge of stormwater disposal via infiltration to ground. There are a range of options available for the collection, treatment and disposal of stormwater. Detailed stormwater solutions are to be determined by the developer in collaboration with Council at subdivision stage and in accordance with Environment Canterbury requirements. Systems will be designed to integrate into both the transport and reserve networks where practicable. The public stormwater system will only be required for runoff generated from within the road reserve.
- Sewer A gravity sewer connection will be required through an extension to the existing sewer network to the boundary of the ODP area. A gravity sewer connection to the new Eastern Selwyn Sewerage Scheme pump station on Selwyn Road will required via a sewer connection through the adjoining Faringdon subdivision.
- Water The water reticulation will be an extension of the existing Rolleston water supply. If required, an additional bore could be established within the site to assist servicing for the southern development areas in Rolleston in accordance with the upgrades identified for the township.

The provision of infrastructure to service ODP Area 12 shall align with the Council's indicative infrastructure staging plan, unless an alternative arrangement is made by the landowner/developer and approved by Council.



E38-078

Selwyn Diatrict Plan - Township Volume | Part E - Appendix 38



Selwyn District Plan - Township Volume | Part E - Appendix 38



Selwyn District Plan - Township Volume | Part E - Appendix 38



-

Selwyn Diebrict Plan - Township Volume | Part E - Appendix 38

Appendix 1 – cont'd

Consultation and landowner signatures and agreement on inclusion of land and transport links in Outline Development Plan Area 12 – Including CRETS Road, primary and secondary roading, cycleways, reserves and extent of

Living Z zone to provide continuity between Rolleston ODP areas and Faringdon.

27 March 2014

David Smith Team Leader Strategy and Policy Gabi Wolfer Urban Design planner Selwyn District Council P O Box 90 ROLLESTON 7643

ACTION 18 - LAND USE RECOVERY PLAN - Outline Development Plan Area 12b

Dear David Smith and Gabi Wolfer

Thank you very much for your letter dated 17 March 2014 regarding the inclusion of ODP 12b with ODP12a and proposed geotechnical and Preliminary Site Investigation work outlined by the Council. As the seven landowners of ODP12b we jointly support the inclusion of ODP Area 12b as an extension to the Outline Development Plan for Area ODP12 and Action 18 which provides for the identification of priority areas for development and rezoning of the land to Living Z. We agree to the geotechnical investigations proposed by the Council and Preliminary Site Investigations to be undertaken by Tonkin and Taylor. Within the previous Rolleston Structure Plan (RSP 2009) these seven properties sat within SR5 proposed for residential zoned development (stage 2A) from 2017.

We also agree that the Dunns Crossing – Faringdon new collector road and aligned roundabout identified as part of the Christchurch Rolleston & Environs Transport Study (CRETS) is a logical inner boundary for ODP12b. Without the CRETS collector, inner primary and secondary roads shown in Map Area ODP 12a & 12b there is a danger that future development could become much more ad hoc losing an important opportunity now to integrate ODP12a & 12b, with ODP10, PC7, PC8, PC9 and Faringdon, and ultimately with the new Rolleston High School and Foster Recreational Park. Certainly along East Maddisons Road we have already noticed a significant increase in family pedestrian traffic with new neighbourhood connections forming between the new Faringdon and East Maddisons Road communities.

The CRETS collector road linking these areas and ODP 12a & 12b to Faringdon should be seen as an important part of the Council's strategic, RSP and LURP planning process to keep the south east section of Rolleston well integrated and connected. It will become an important alternate transport route supporting the Southern Motorway extension as Road of National Significance and will allow eastern Rolleston residential traffic to continue to move smoothly to towards Selwyn Road and beyond as it does now. We believe the inclusion of ODP12b with ODP12a will greatly assist in safe and efficient transport routes for this area connecting them to the wider areas of the upgraded Springston Rolleston and Selwyn Roads. This is especially important given the growth in areas such as Lincoln (Lincoln Hub), Prebbleton and Hornby.

We appreciate that the final decision on inclusion of ODP12b in the LURP is ultimately the decision of the Minister of Canterbury Earthquake Recovery and we will also be lodging this submission of joint approval with CERA.

In addition to the landowner signatures provided to you on 18 March (attached) the remaining three Dunns Crossing Road landowner signatures are now also provided below.

We look forward to your reply.

Yours sincerely

Angelene HOLTON (03 3477409) 617 East Maddisons Rd

Signed:

MACKIE FAMILY TRUST (for 3/144 Dunns Crossing Rd) (03) 3773956 1095 Dunsandel Hororata Road, R D 2 Leeston

Signed:

rpio

Peter SAVAGE (021 0755397) 130 Dunns Crossing Rd

Signed:

Lindsay & Judith BLACKMORE (03 3477656) 108 Dunns Crossing Road

1 Blackmon Signed: -

Lot 3 DP 74311 BLK III Leeston, 4.0650 ha

27 March 2044 Date:

Lot 3 DP 70352 BLK III Leeston SD-Int in R/W Easement DP 72978 Lot 4 DP 70352, 4 ha

Date:

1 DP Lot 70352 BLK III Leeston SD, 4 ha

Date: 28MAR14

Lot 2 DP 61278 BLK III Leeston SD

Date: 29-3-14 29.3.14

Gabi Wolfer Urban Designer Selwyn District Council ROLLESTON

LAND USE RECOVERY PLAN - L2 OUTLINE DEVELOPMENT PLAN - (OPD12)

Dear Gabi

As landowners of the remaining 400m non-residential frontage of East Maddisons Road (Map 1) we seek to be included with ODP12 (Living Z) and in any discussions the Council enters into on ODP12.

The draft outline plan (L2 ODP) provides significant and logical opportunities for transport, curb and channelling, pedestrian and gravity fed wastewater connectivity for ODP12, ODP10, and the Faringdon Subdivision. It also offers wider community, time saving and safety benefits for PC9, PC7, and PC8 housing developments (including the new primary school) through streamlined primary roads and a major change in the intersection layout at East Maddisons Rd and Goulds Rd. The south-east ODP's and PC areas will benefit from significantly safer transport routes connecting them to the new Rolleston High School, Foster Recreation Park and Selwyn Rolleston Road.

We believe that the inclusion of our land (33.34ha) in ODP12 will assist the Selwyn District Council provide for the future community connectivity of Rolleston and as such we wish to be involved in discussions. It will also show Council's willingness to meet the requirements of LURP Action 48 by providing a supportive regulatory environment for landowners seeking to be involved in the LURP process:

Selwyn District Council is directed, pursuant to section 24(1)(c) of the CER Act, to make any changes or variations to abjectives, policies and methods in its district plan (in addition to those directed in other actions in this Recovery Pian) tha it considers are appropriate to enable and support recovery and rebuilding in accordance with this Recovery Pian. If issues impeding recovery are identified, a request may be made to the Minister for Canterbury Earthquake Recovery to use interventions under the CER Act to make changes to the district plan

We look forward to you reply.

Yours sincerely

Angelene HOLTON 617 East Maddison's Rd Signed: Hayley and Mike MOYNIHAN 627 East Maddisons Rd

Signed:

Louise WILKINSON 605 East Maddisons Rd

non

Signed: / / /

1 well Malcolm MAIN 597 East Maddisons Rd

Signed: MA.R

Lot 3 DP 74311 BLK III Leeston, 4.0650 ha

10 have 2014 Date:

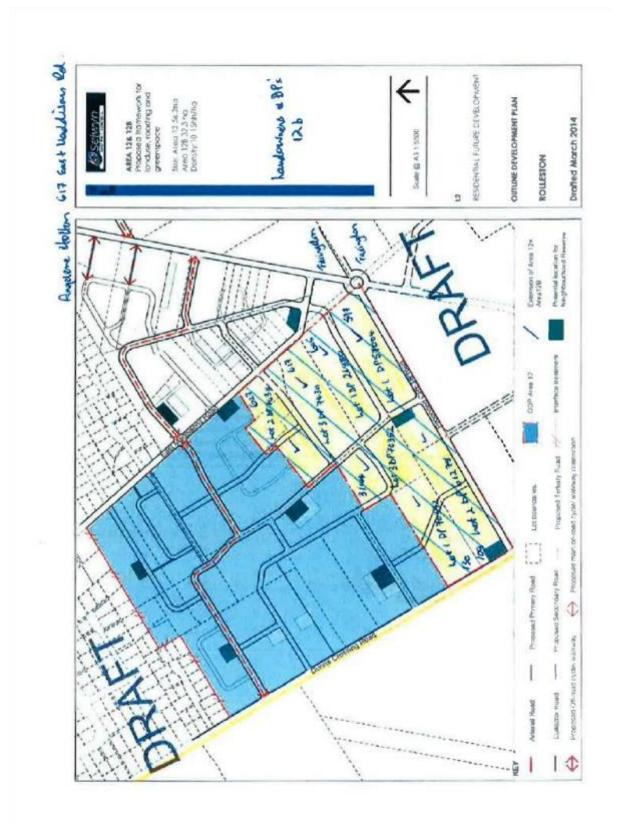
Lot 2 DP 74311 BLK III Leeston, 4.8570 ha

Date:

Lot 1 DP 26880 BLK III Leeston, 4.0469 ha

Date: 17-03-2014 Lot 1 DP 57004 BLK III Leeston. 20.3750 ha

3/14 Date:



APPENDIX 2 - SDC Support for ODP12B inclusion in Land Use Recover Plan - MAP A



COMMENTS ON LAND USE RECOVERY PLAN REVIEW

To:

Land Use Recovery Plan Review Environment Canterbury PO Box 345 CHRISTCHURCH 8140 <u>lurp@ecan.govt.nz</u>

From:

SELWYN DISTRICT COUNCIL

Address for service: PO Box 90 ROLLESTON 7643 Attention: Jesse Burgess E: Jesse.burgess@selwyn.govt.nz

- The Selwyn District Council wish to make the following comments on the Land Use Recovery Plan (LURP) Review.
- 2. These comments relate to Action 18 of the LURP.

Introduction

- LURP Action 18 directed the Selwyn District Council (SDC) to amend its District Plan to include zoning and outline development plans (ODPs) for six areas around the township of Rolleston. These areas were identified within Chapter 6 of the Regional Policy Statement (RPS) as being suitable for greenfield housing development.
- 4. The RPS provides a solid policy framework for achieving integrated, connected and attractive living environments across the wider township. However, given this high level framework, the development of the ODPs required further detailed assessment of the resultant residential form and provision of infrastructure.
- 5. SDC has undertaken an extensive review of infrastructure provision for the new ODP areas in Rolleston, and in particular the provision of wastewater management in accordance with the Council's Long Term Plan. This review has determined that in order for the Council to provide sufficient capacity within its network for ODP Area 12, the sewer main will need to be laid along East Maddisons Road. The reconfiguration of infrastructure has subsequently meant that additional land needs to be included within the Rolleston greenfield urban growth area.

Proposed Amendments

 SDC therefore seeks to include an additional 31 hectares of land to the greenfield housing development areas, being land bounded by Outline Development Area 12 to the north-west, East Maddison Road to the north-

www.selwyn.govt.nz

Selwyn District Council, 2 Norman Kirk Drive Rolleston /PO Box 90, Rolleston 7643. Tel: 03 347 2800 Fax: 03 347 2799 Email: admin@selwyn.govt.nz

Proposed Action

16. SDC proposes that an additional 31 hectares of land, bounded by Dunns Crossing Road, East Maddisons Road and ODP Area 12 is included within the greenfield development areas for Rolleston as ODP Area 12B. The inclusion of this land would require the SDC to amend the District Plan to include zoning and an Outline Development Plan in accordance with Chapter 6 of the RPS to provide for ODP Area 12B.

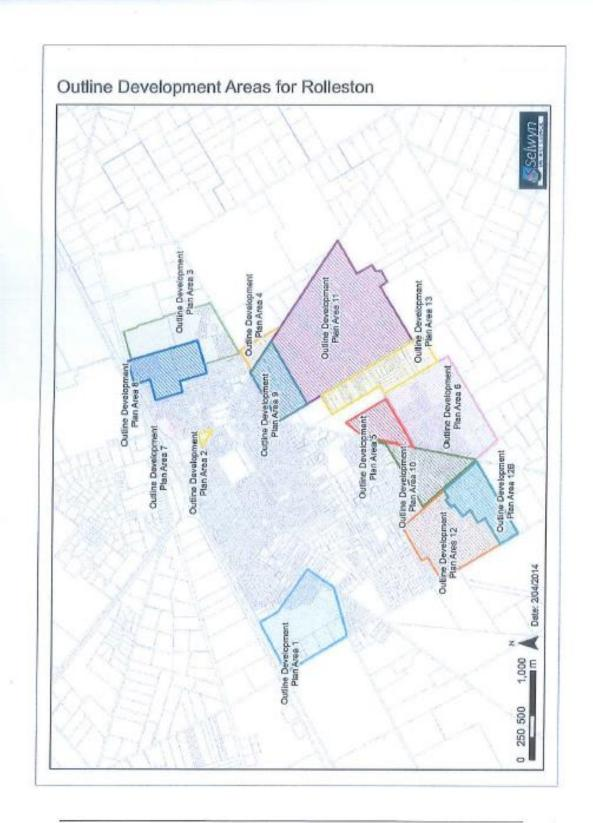
Conclusion

17. SDC considers that the proposed inclusion of the ODP Area 12B provides for the optimisation of the infrastructure required for the servicing of existing ODP areas and creates an easily definable urban form for the south-western edge of the Rolleston Township. The availability of additional land for greenfield development will also contribute to the supply of dweilings in the Rolleston market, thereby creating additional affordable housing opportunities.

Dated 29 May 2015

David Ward

Chief Executive - Selwyn District Council



E38-002

Solvyn Disbliet Plan - Township Volume | Part E - Appendix 38

APPENDIX 3 – LURP Submission July 2013

31 July 2013

Draft Land Use Recovery Plan Canterbury Earthquake Recovery Authority Private Bag 4999 Christchurch 8140

Dear Hon Gerry Brownlee

SUBMISSION: LAND USE RECOVERY PLAN FOR GREATER CHRISTCHURCH

I am writing to you to have my property included in the Land Use Recovery Plan (LURP) and Selwyn District Plan. I believe there is very good reason to include my property at 617 East Maddisons Road as part of Outline Development Plan Area 12, and in fact to complete the rezoning of the last 400m of East Maddisons Road between Gould's Road and Lowes Road as residential. It is currently zoned inner plains (see Map 1). I submitted on the LURP in April 2013 and during Plan Change 7. I request inclusion of my property in the LURP. My PC7 submission from 2009 is (http://www.selwyn.govt.nz/ data/assets/pdf_file/0008/26927/S16-Angelene-Holton.pdf).

Details are: Valuation No. 24055-34600 Location 617 East Maddisons Road Legal Description LOT 3 DP 74311 BLK III LEESTON SD New Legal Description, Certificate of Title 42D/967 Ward No. 5 Zone 1B Use 21 Category LI9B TORAS 111000 Property Area (hectares) 4.0650

Where there is adjacent infrastructure as in the case of my property adjacent to Outline Development Area 12, land owners like myself wishing to develop their properties should be able to do so. I submit my property (Map 1) should be included within the extent of the LURP Brown and Greenfield Priority Areas for Rolleston (Map 2 – LURP Map A).

Previously Rolleston residents have provided extensive input into the Council approved Rolleston Structure Plan (RSP 2009) which was discarded in preference for discussions between Council and private landowners. I attended several public meetings contributing to that the RSP plan in good faith. My property is at 617 East Maddisons Road and sits between Gould's Road and Lowes Road and under the RSP is within SR5 (MAP 3 & 4). The SR5 area was due for residential development (MAP 3 stage 2A) from 2017 – 2026. In contrast the Greenfield Priority Areas such as ODP 6,9, 11, 13 now identified in LURP Map 1 (e.g. SR7, SR8, SR14) were not scheduled for development 2027-2041 and 2041-2075. I have also been informed by SDC planners that under the LURP there will be <u>no</u> development for my property. This is despite previous consultation under the RSP 2009 and its <u>excellent connectivity</u> with proposed Greenfields Priority Area directly across the road (ODP 10), existing Zone Z residential (ODP12) at the back boundary and the new Faringdon Subdivision (ODP 6) within 200m at Goulds Road (see Map 2).

The Rolleston Structure Plan (MAP 3 & 4) also included provision of a primary road through the back boundary of my property to unite Dunns Crossing Road with East Maddisons Road. The road would considerably reduce the long distance residents had to travel to either access Lowes Road or Goulds Road thus gaining quicker access to inner Rolleston, Lincoln and Christchurch City via Selwyn Road.

SDC planners indicated that even after 2028 my land would not be needed for development as all the predicted future growth of Rolleston would now be intensified and taken up within existing residential and Greenfield Priority Areas under the LURP. In effect the entire length of East Maddisons Road between Gould's and Lowes Rd will be residential except for 400m of road frontage which will remain inner plains zoning and with no kerb and channelling. The SDC planners at the LURP meeting informed me that a Private Plan Change would be unsuccessful even though my property would soon have excellent connectivity to water and waste infrastructure and was previously indicated for residential development in the Rolleston Structure Plan.

The Council's proposal under the LURP is quite unfair for owners like myself seeking to develop their properties along with the rest of the land owners along on East Maddisons Road. I find it difficult to see how the LURP areas in Rolleston will provide the right drivers to improve housing affordability unless additional land becomes available for development. The SDC is both conservatively estimating the demand for housing in on one hand and restricting the supply of land for development on the

other. It is estimated by landowners on ODP Area 10 that less than 10 of the 22 landowners in this area wish to subdivide their properties. The remainder wish to retain their current lifestyles and will land bank their properties into the future. The SDC planning environment still remains highly restrictive and complex with high development, consenting and compliance costs. While the current SDC proposal may assist the Council to infill existing residential areas over an extended period of time, it is difficult to see how it will improve housing affordability.

I fully support government's moves to increase New Zealand housing affordability. I support reforming the RMA and LGA and suggestions that the government intervene in land allocation processes currently controlled by Councils. I believe that the Councils district and plan change processes are too complex, restrictive and are bureaucratically overburdened contributing to the escalating cost of housing in Christchurch. The current process using Council staff, such as Selwyn District Council, Commissioners or the Environment Court and ODP's is costly and fraught with difficulty for land developers. There is excessive and unnecessary intervention in property development.

I also believe there should be an independent review to determine how Council staff have been able to enter into private agreements resulting in a dramatic change from the Rolleston Structure Plan and agreed planning priorities.

I firmly believe that government should assist Councils to refocus their efforts less on land allocation and more on the providing supporting infrastructure for development for those land owners such as myself wanting to subdivide. For this reason I support a process which is managed independently of Council's. I also believe that there needs to be an urgent overhaul of the RMA and LG Act to refocus Council infrastructure priorities and to accordingly reduce their land allocation powers.

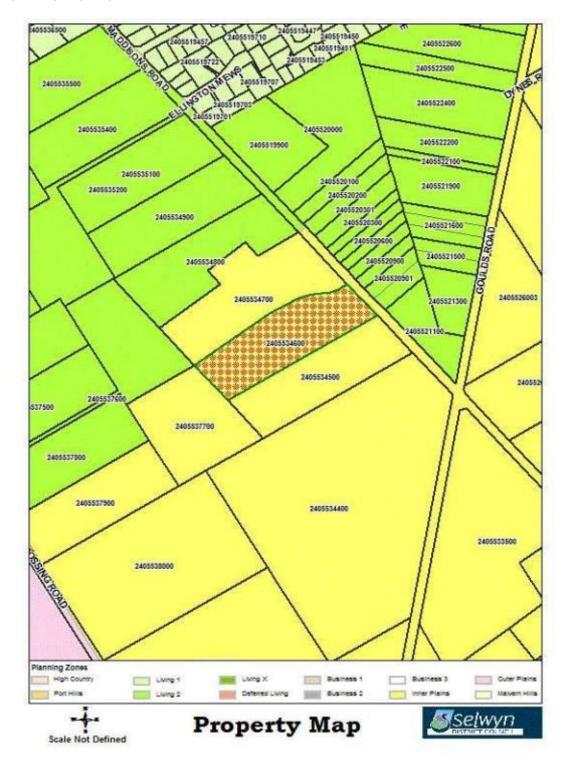
In addition to requesting my property be included in the LURP plan for Rolleston, I also wish to be included in any future consultation on the Land Use Recovery Plan.

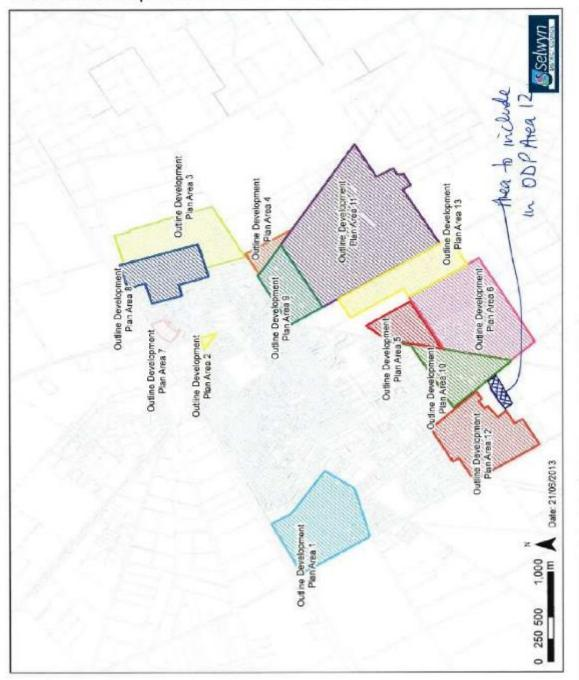
Yours sincerely

Angelene Holton

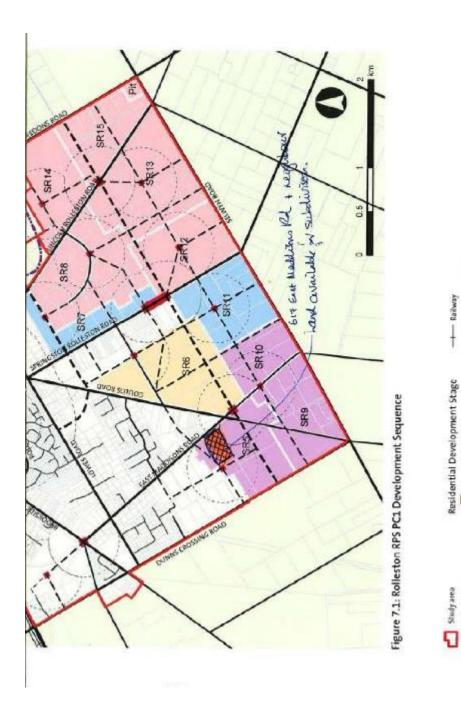
A Holton Submission

Map 1 Property Map





Outline Development Areas for Rolleston



Map 3 Position of property within Rolleston Structure Plan

Proposed local (secondary) roads

Indicative local (mimor) made

1

tocal (minor) roads

Proposed main (primary) road:

0000

Neighbourhood Certre

» 5 Minute Walk (400m)

Ruralland

Local Centre

.

Stage 1:2007-2016

---- Naise Contour

Town Centre

sbeor (yreming) nieM

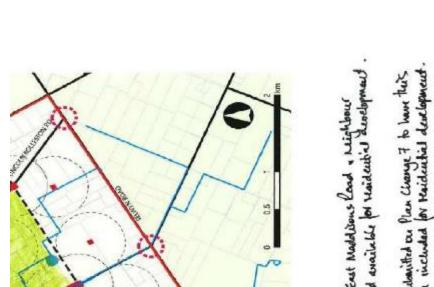
I

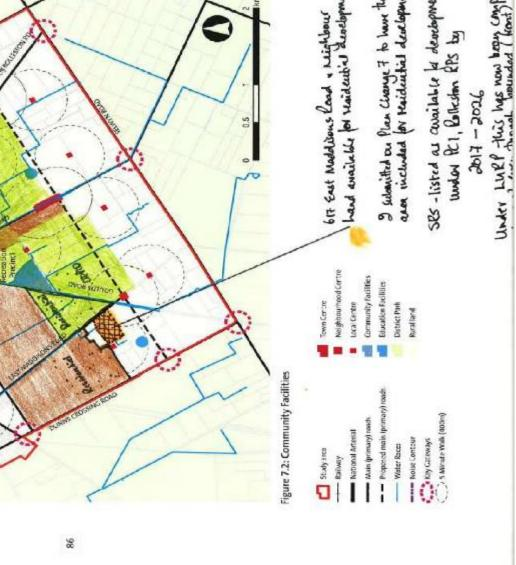
National Arterial

Local (secondary) roads

1 I

1





Terrar