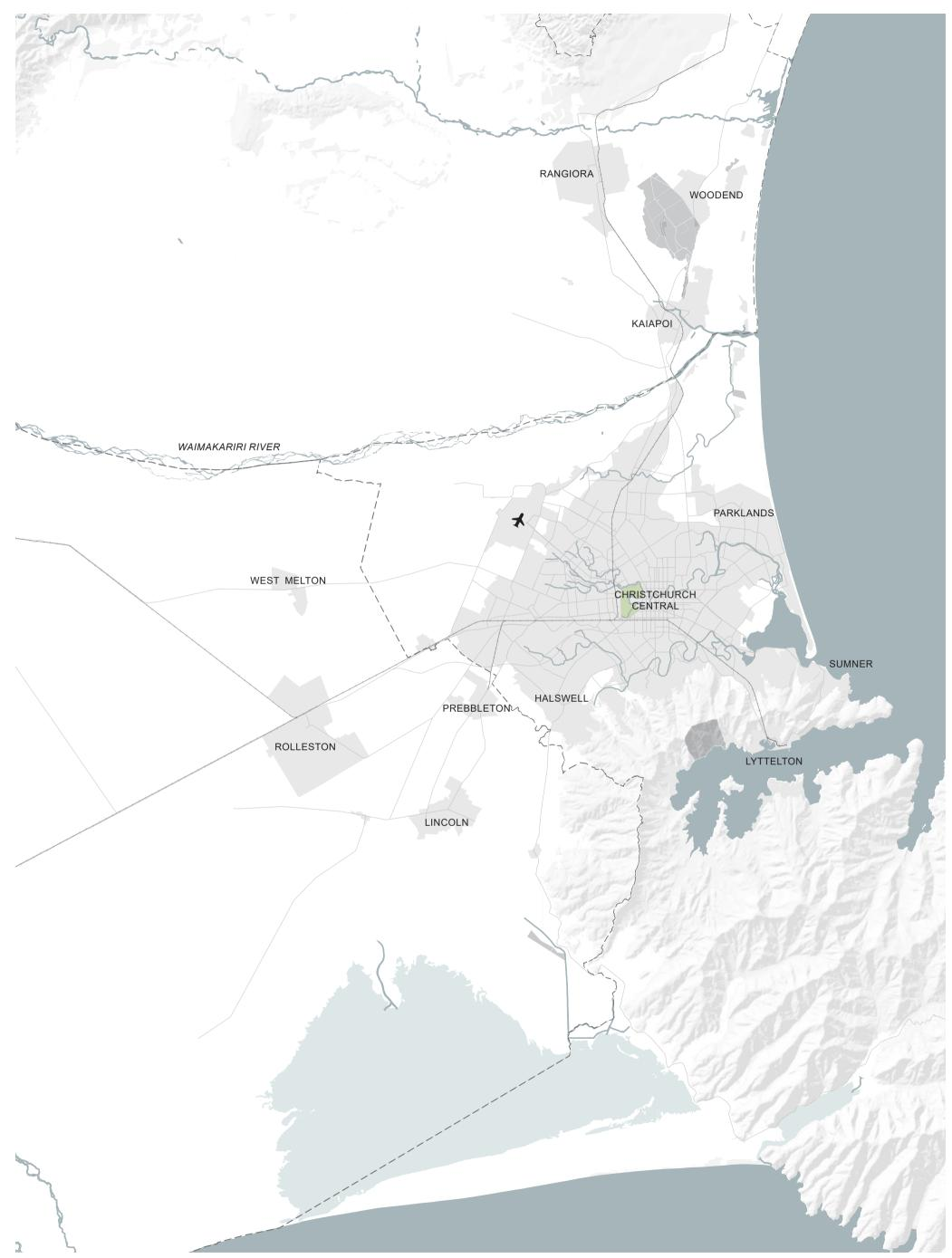
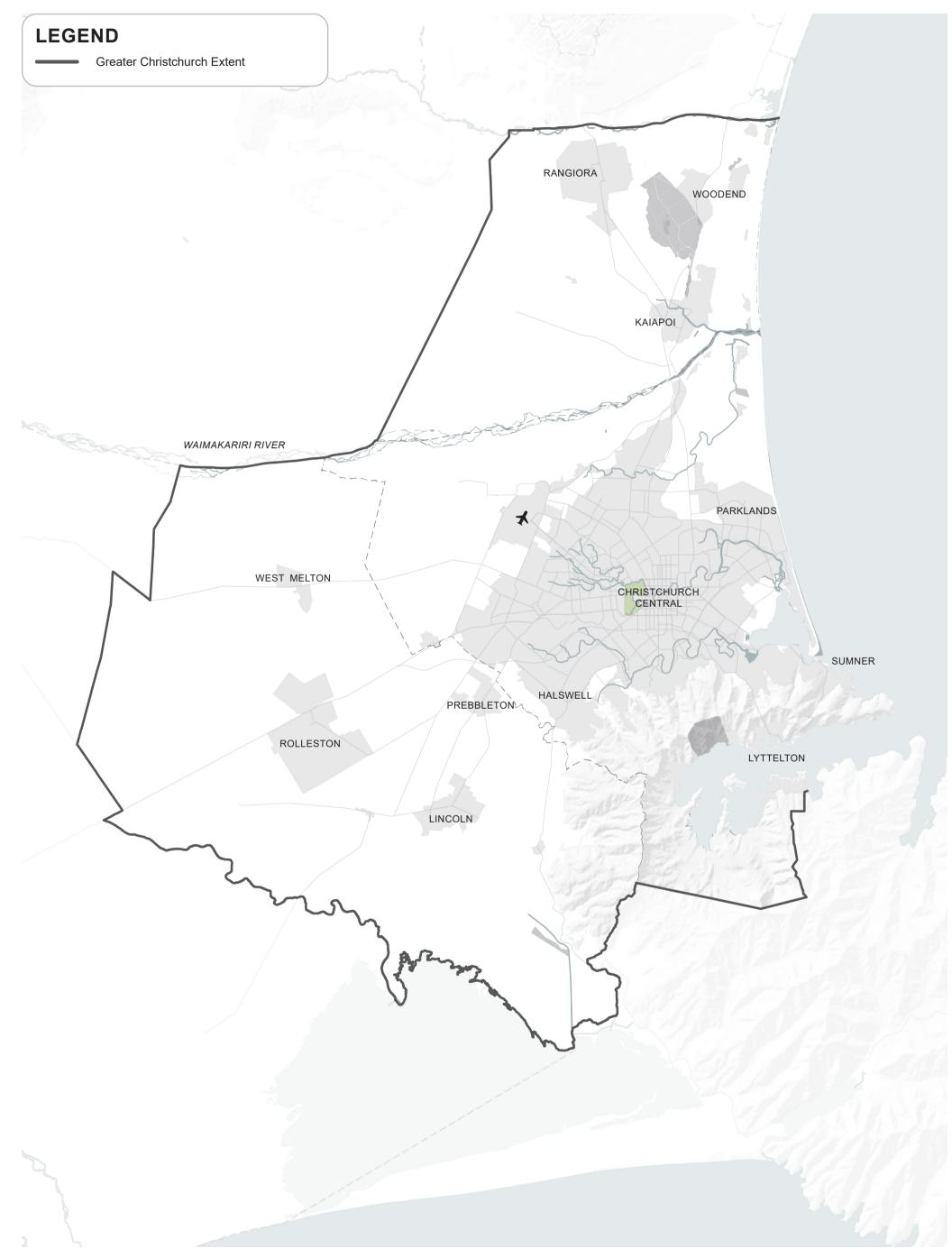
GREATER CHRISTCHURCH SPATIAL PLAN BASE MAP

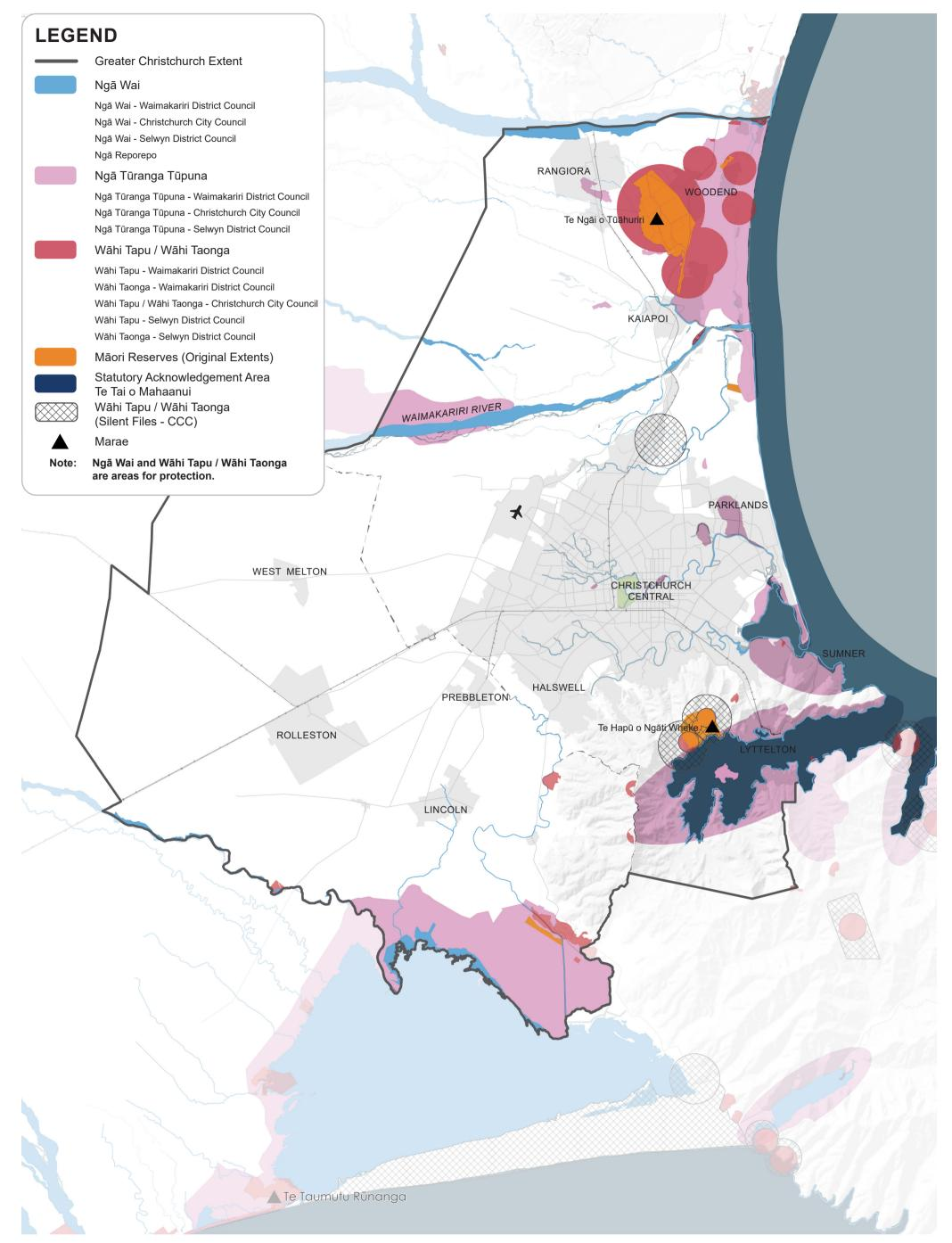


BASE MAP



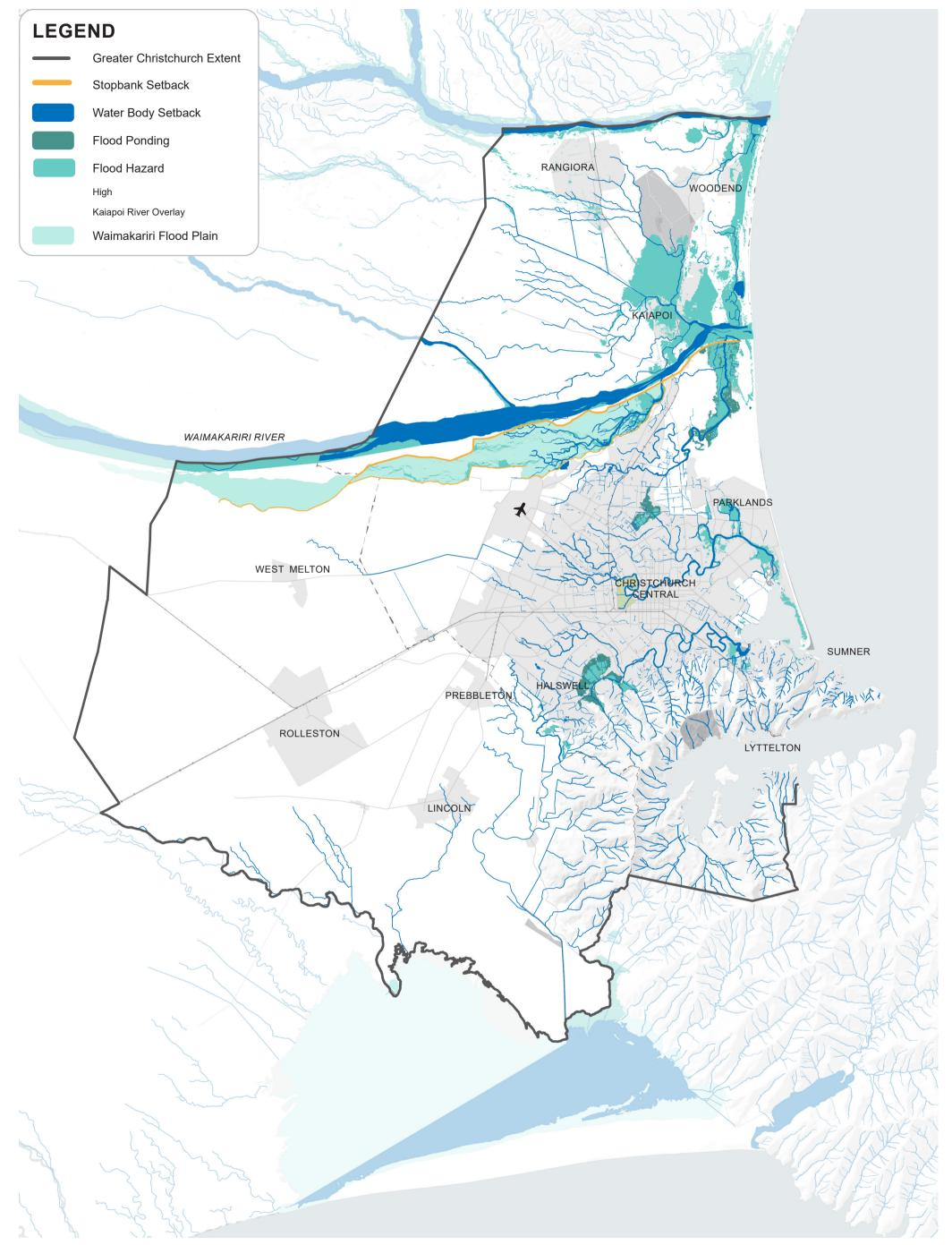
NTS

CULTURAL SIGNIFICANCE



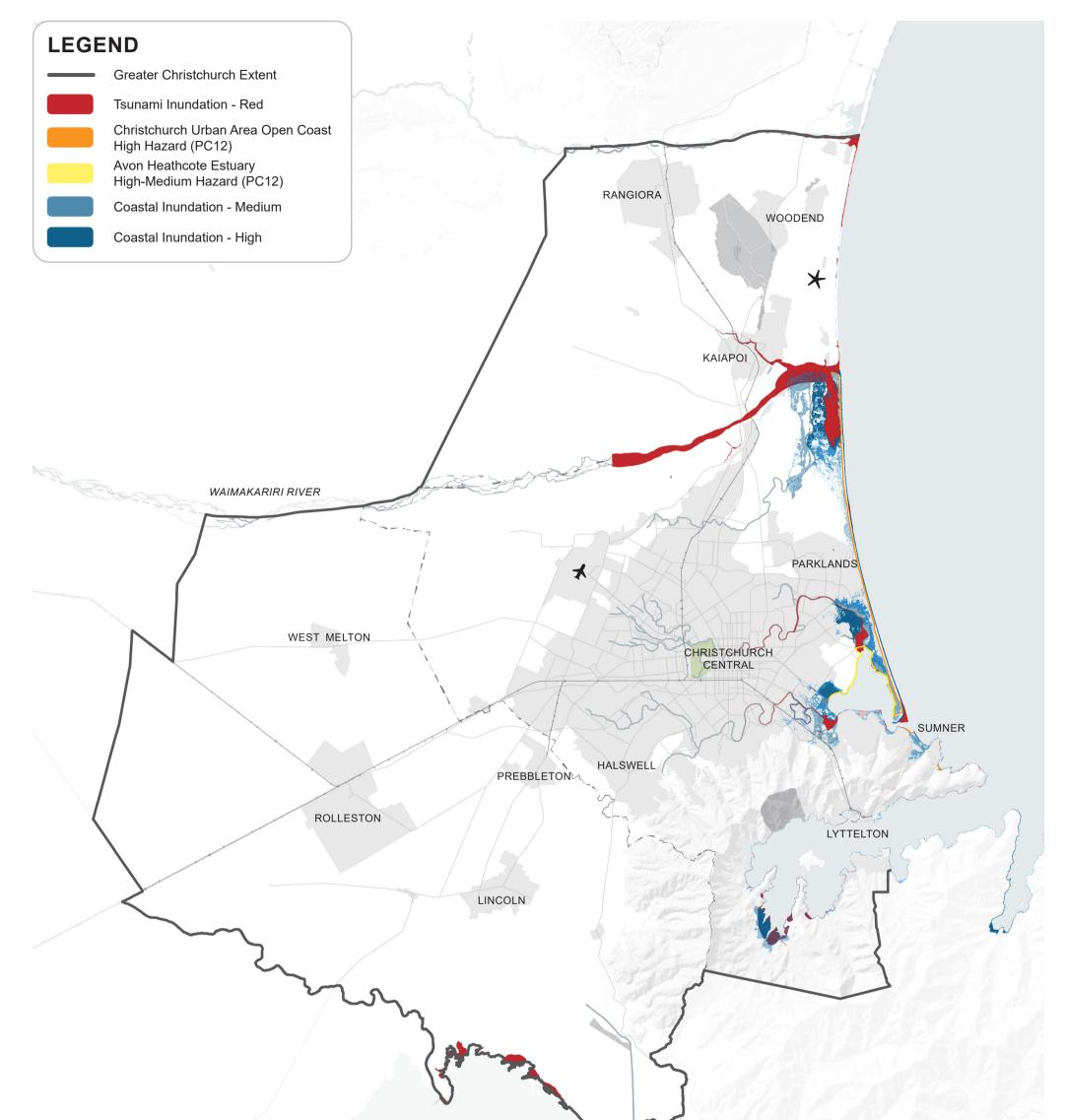
NTS

NATURAL HAZARDS - FRESHWATER



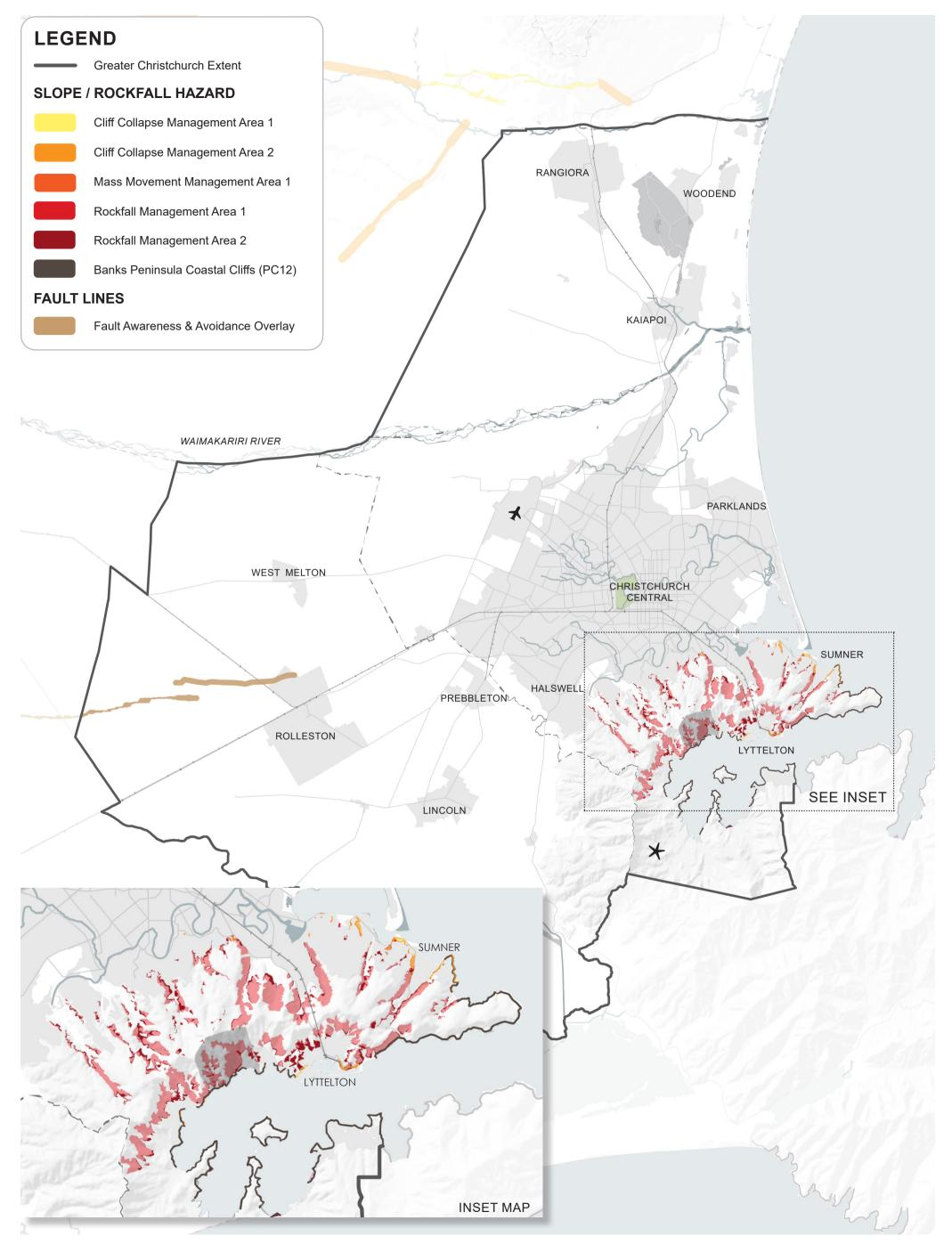
NTS

NATURAL HAZARDS - COASTAL

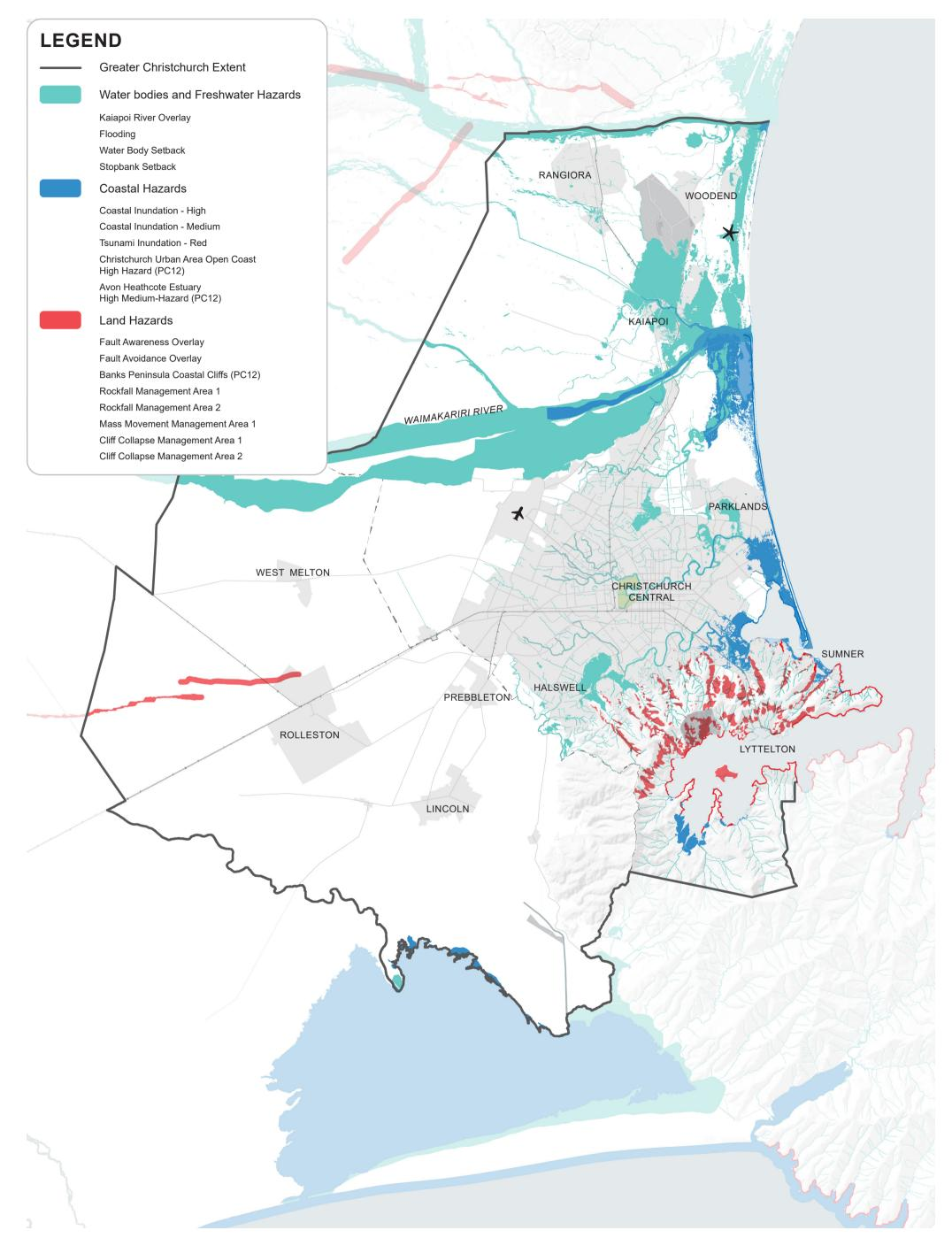


NTS

NATURAL HAZARDS - LAND

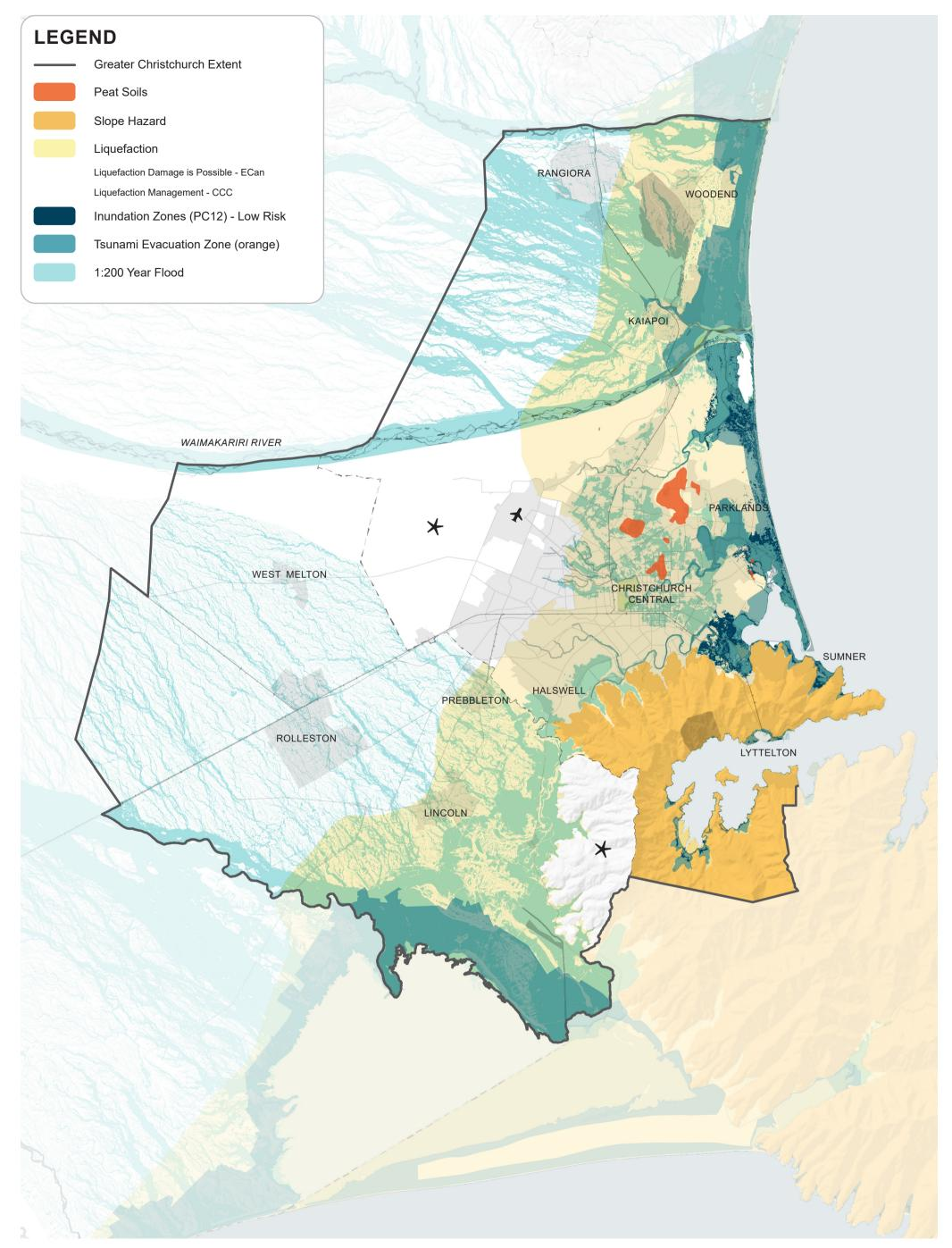


NATURAL HAZARDS - OVERVIEW



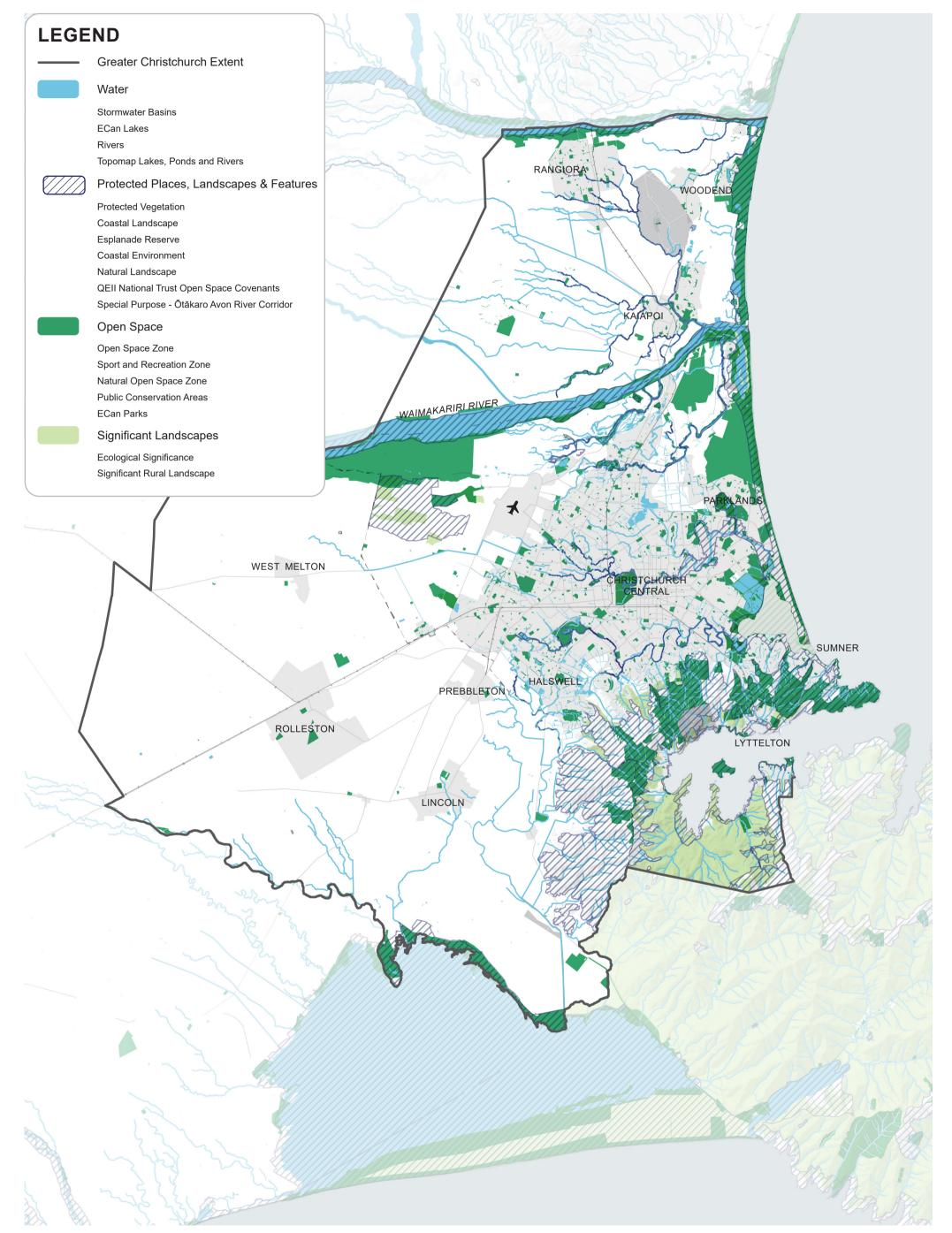


NATURAL HAZARDS - NEGOTIABLE CONSTRAINTS



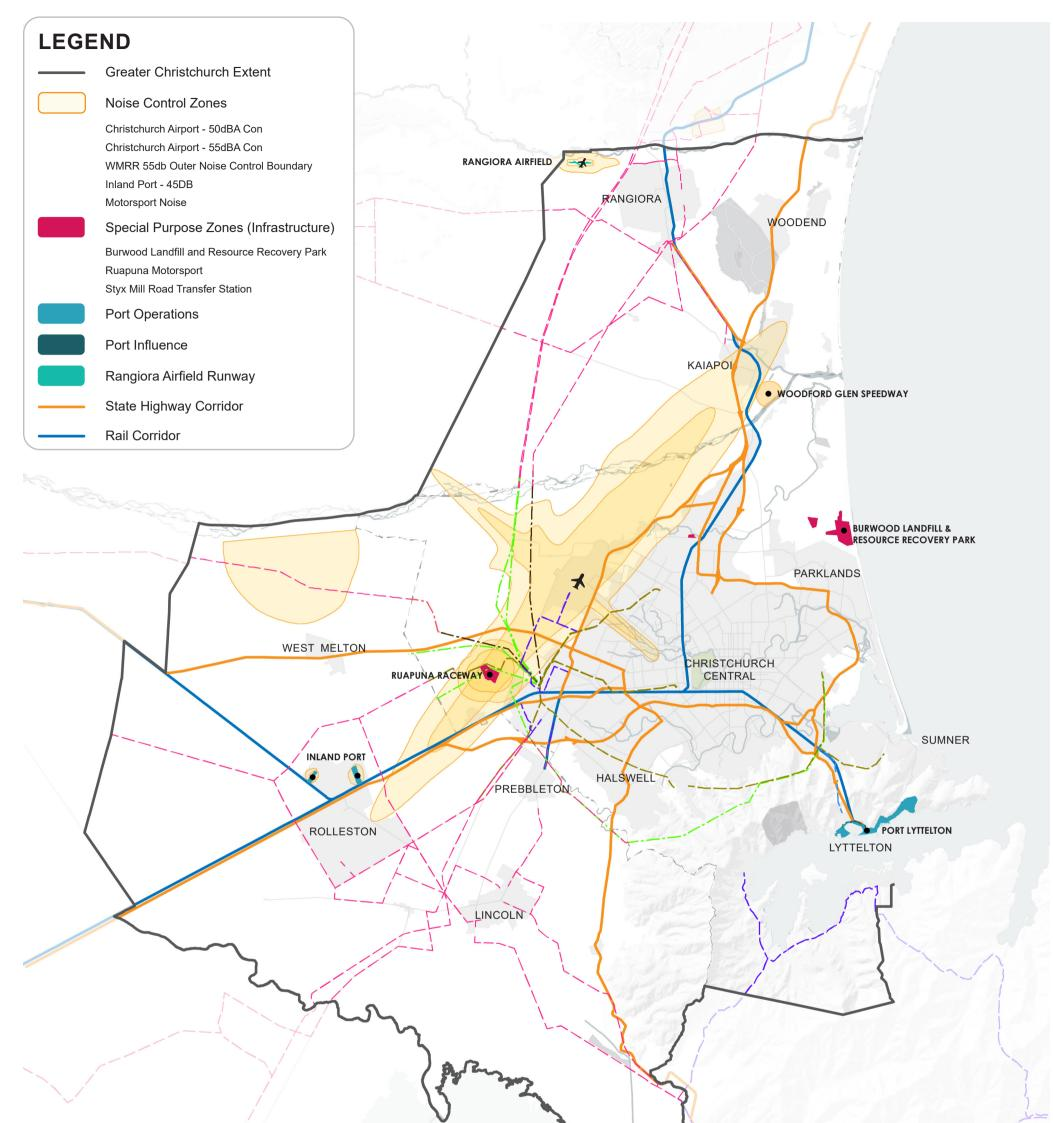
NTS

GREATER CHRISTCHURCH SPATIAL PLAN ENVIRONMENTAL



NTS

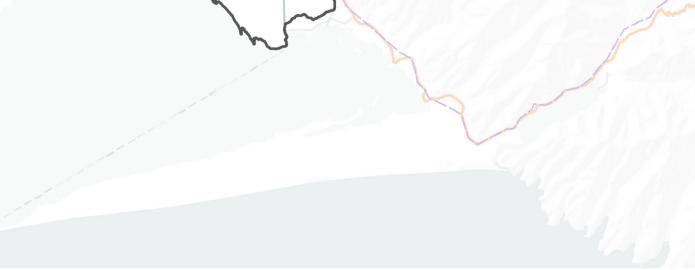
GREATER CHRISTCHURCH SPATIAL PLAN INFRASTRUCTURE





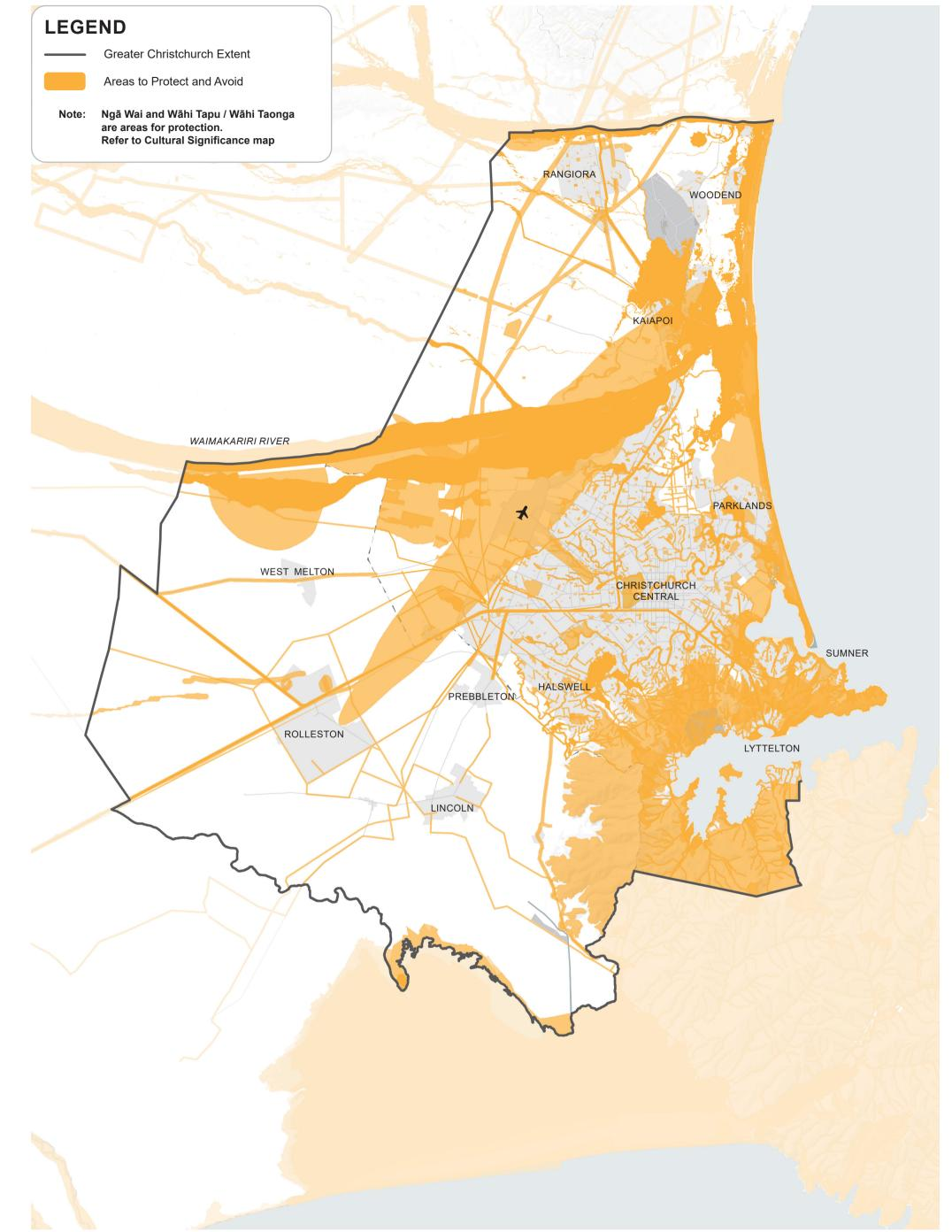
——— Power Lines

- **———** 11kV Orion Power Lines
- **———** 33kV Orion Power Lines
- ——— 66kV Orion Power Lines
- • 66kV Transpower Power Lines
- - 110kV Transpower Power Lines
 - -- 220kV Transpower Power Lines



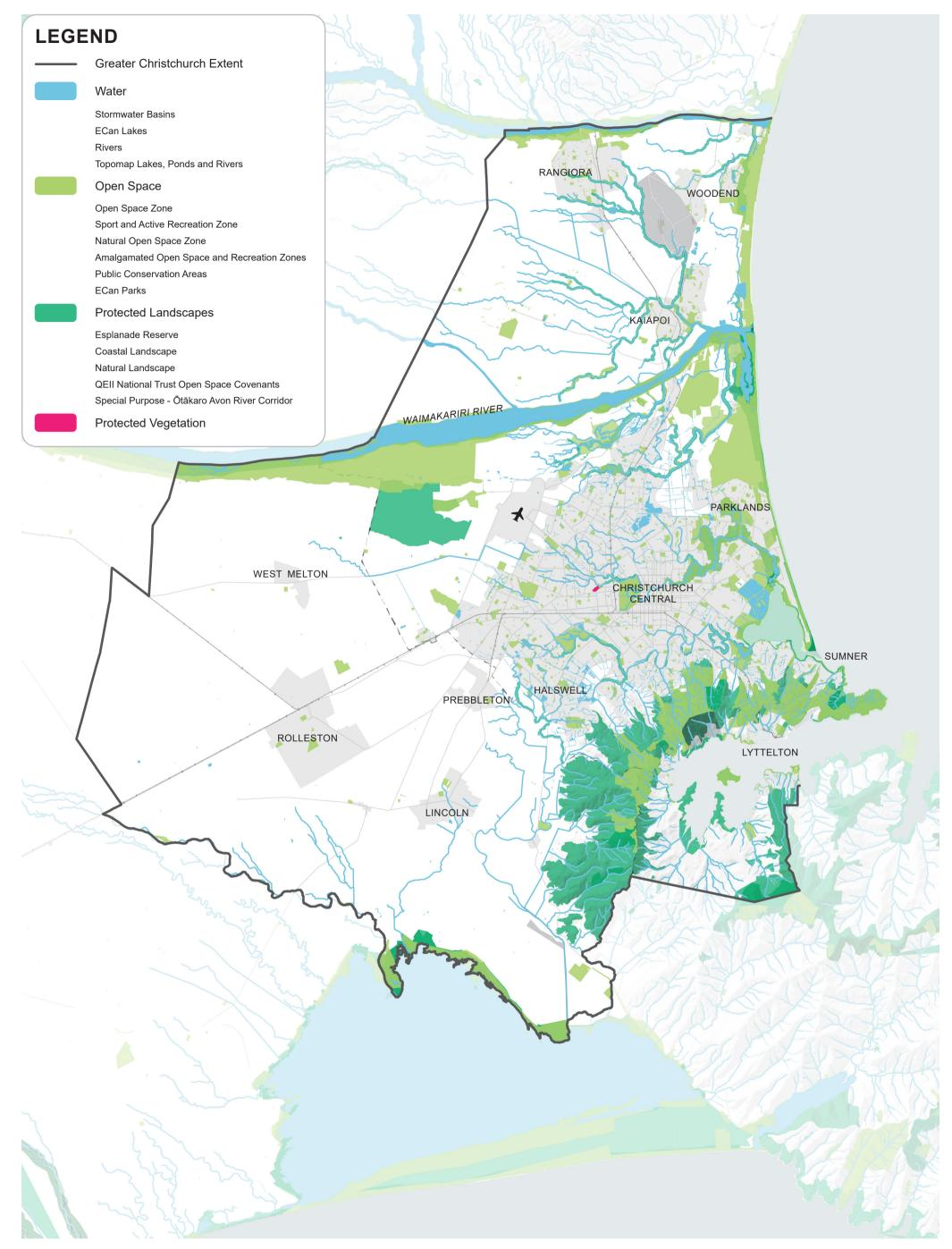
NTS

AREAS TO PROTECT AND AVOID



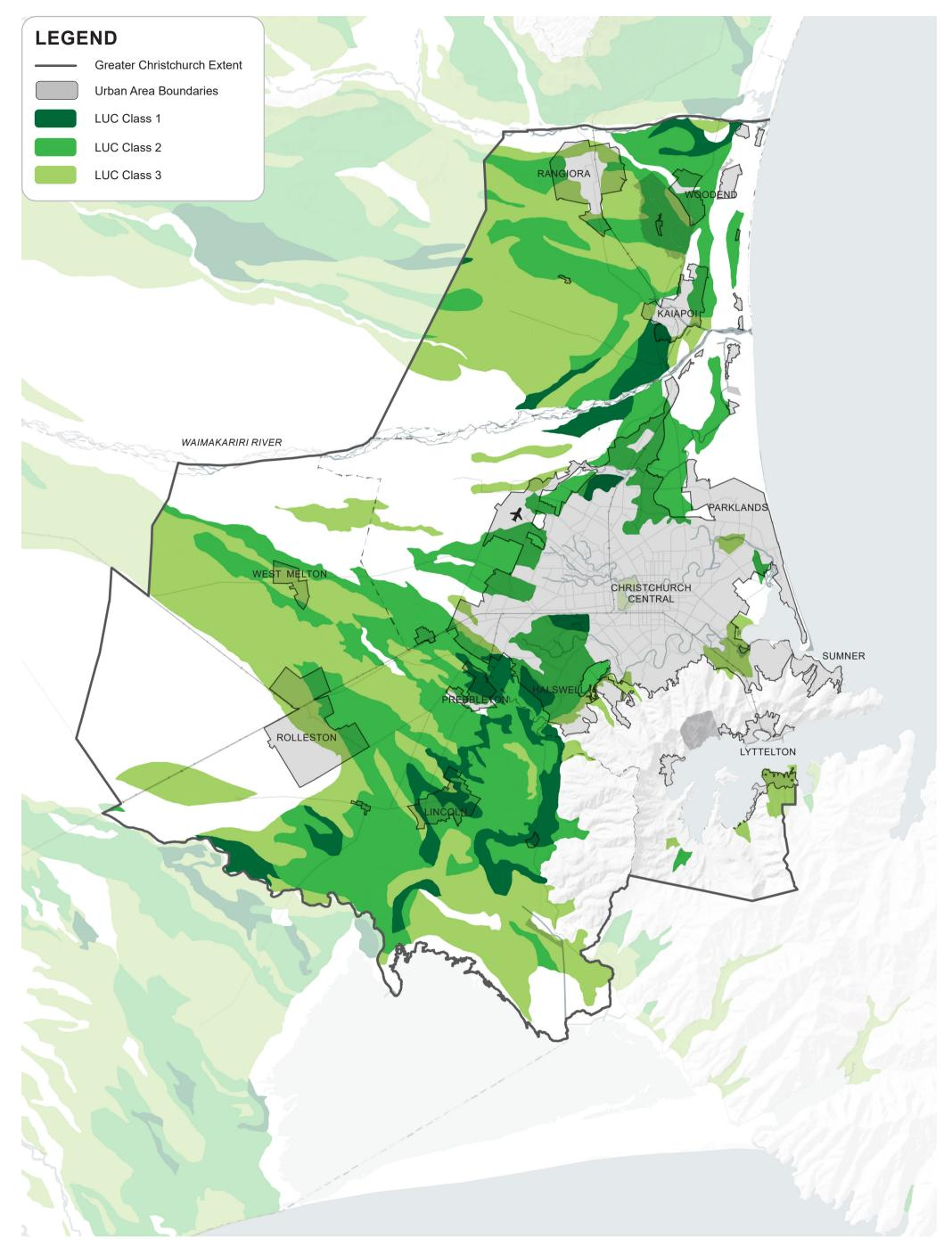
NTS

BLUE GREEN NETWORK



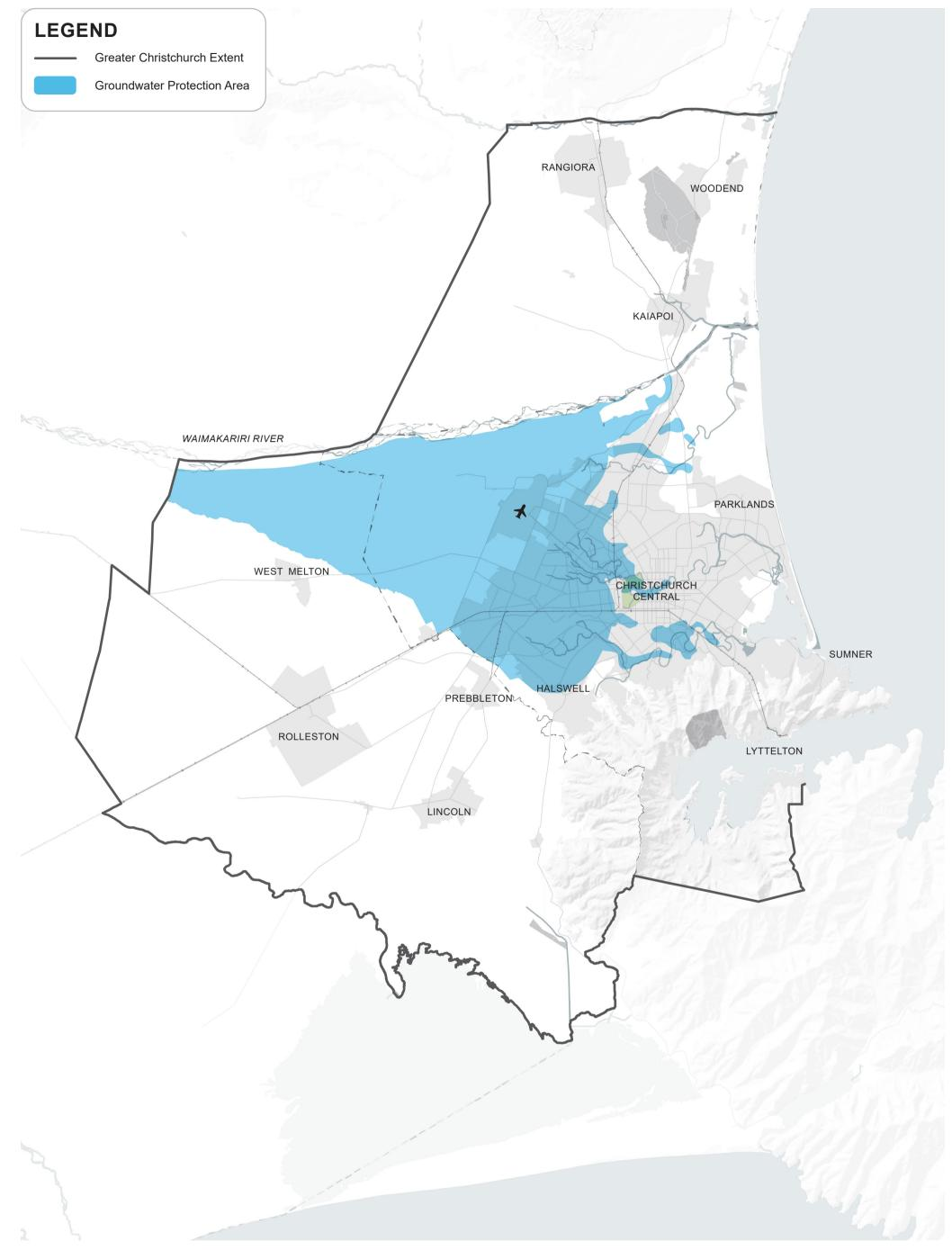
NTS

LAND USE CAPABILITY



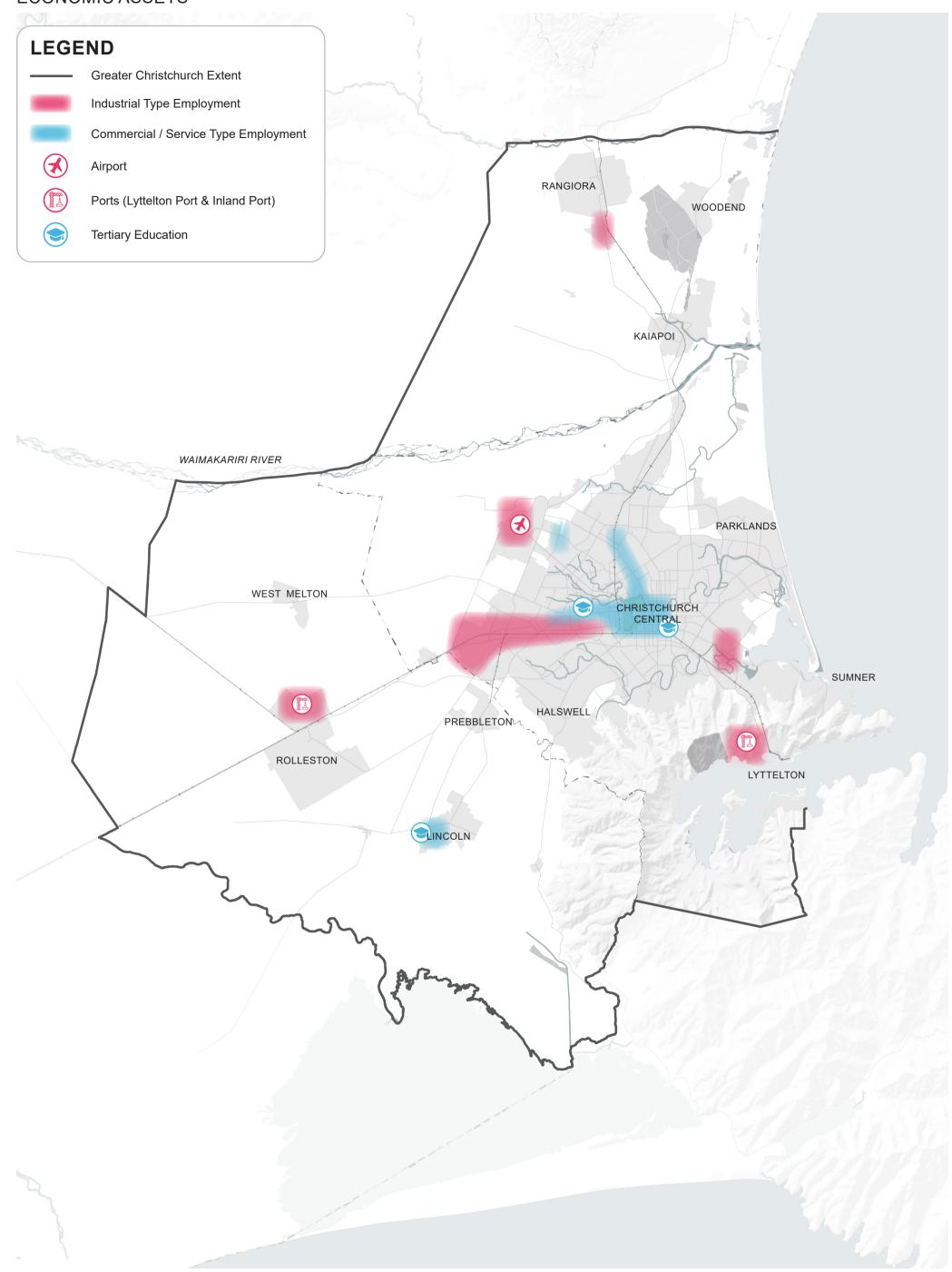
NTS

GROUNDWATER PROTECTION



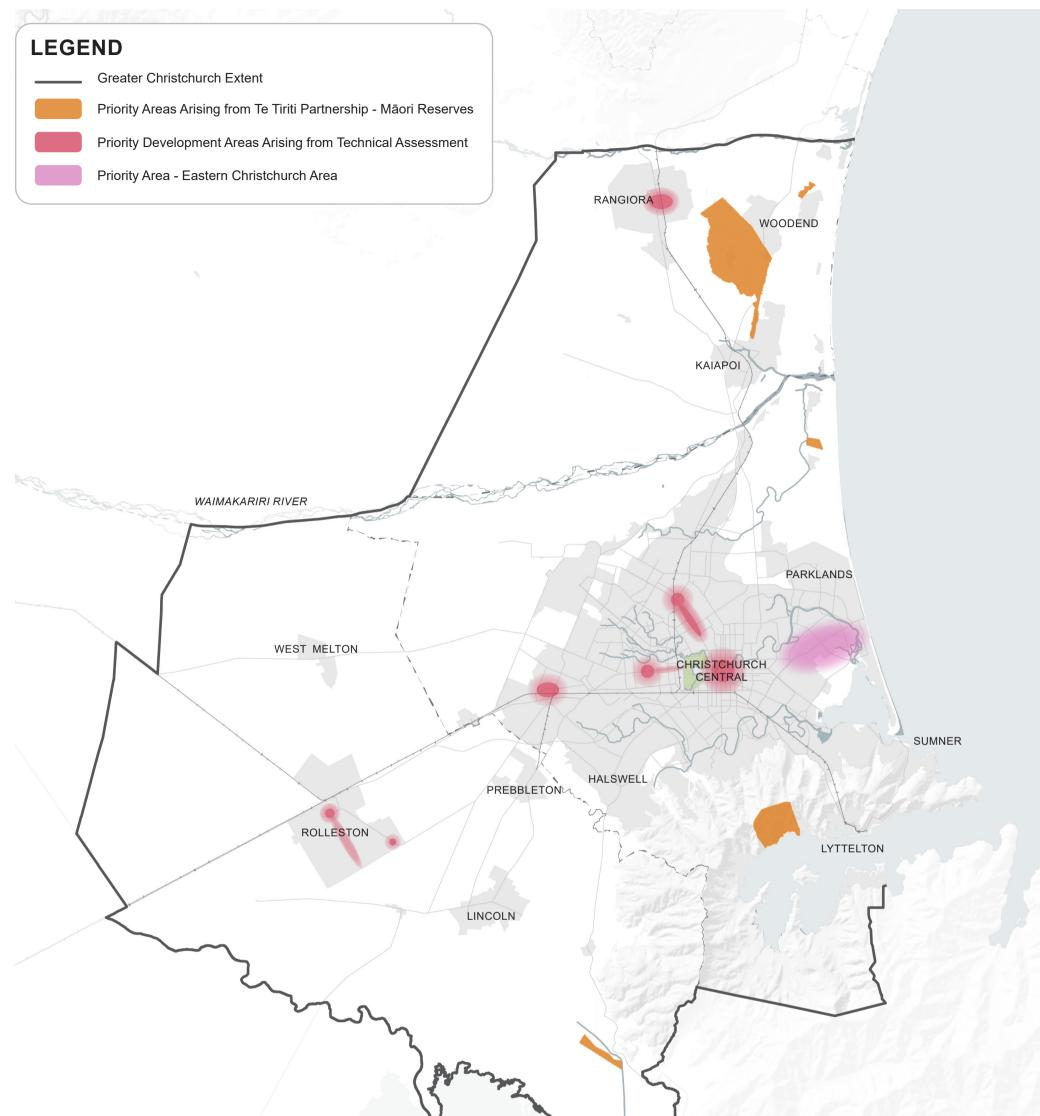
NTS

GREATER CHRISTCHURCH SPATIAL PLAN ECONOMIC ASSETS





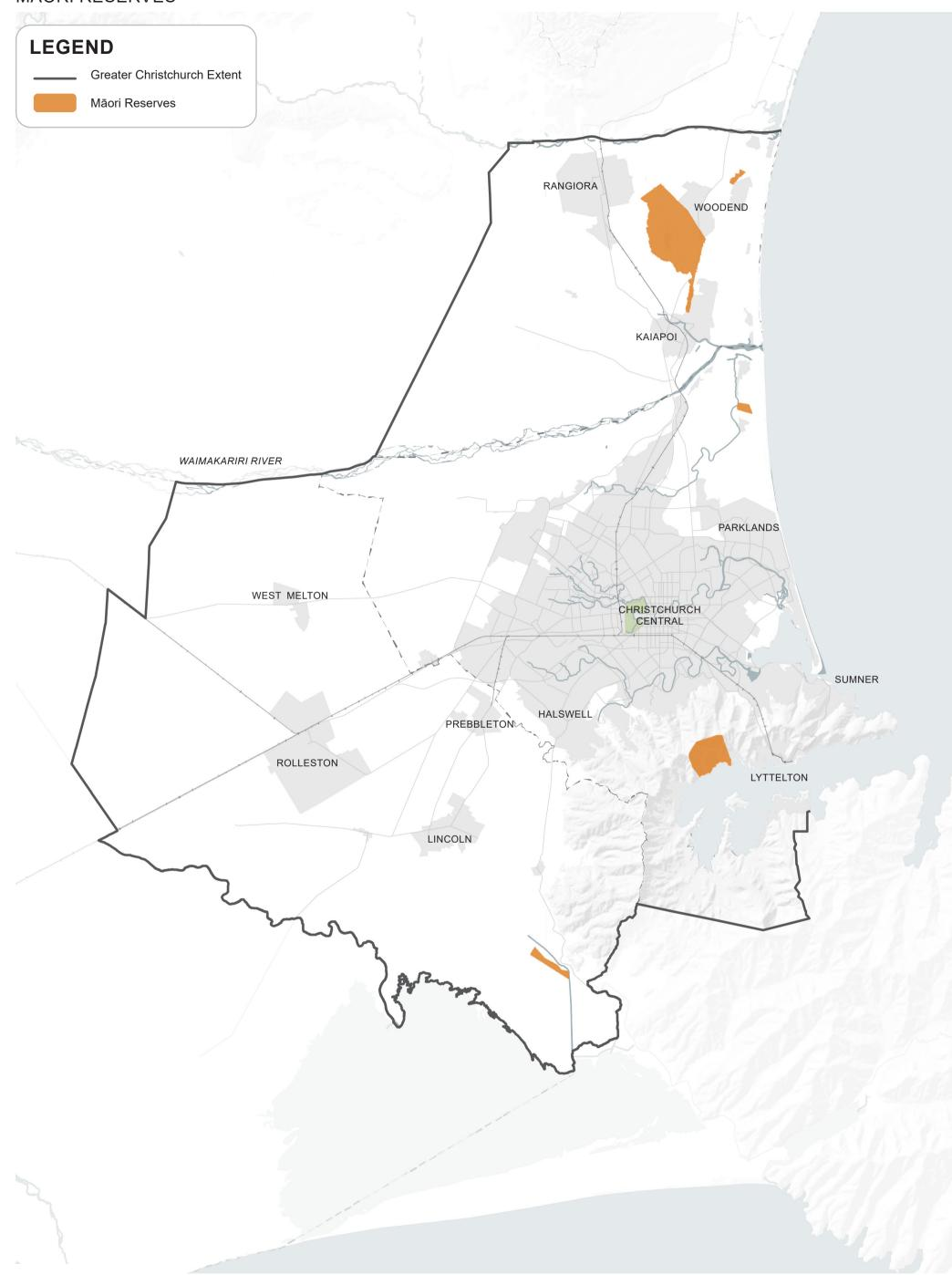
PRIORITY DEVELOPMENT AREAS



Note: This map shows the Māori Reserves, but that the Priority Areas arising from Te Tiriti Partnership include Kāinga Nohoanga on Māori Reserves and in Urban Areas.

NTS

GREATER CHRISTCHURCH SPATIAL PLAN MĀORI RESERVES





REGIONAL PLAN

